Public Document Pack

Planning Committee Agenda



To: Councillor Chris Clark (Chair) Councillor Leila Ben-Hassel (Vice-Chair) Councillors Joy Prince, Clive Fraser, Humayun Kabir, Jamie Audsley, Gareth Streeter, Scott Roche, Ian Parker and Lynne Hale

> Reserve Members: Toni Letts, Bernadette Khan, Caragh Skipper, Stephen Mann, Pat Clouder, Andrew Pelling, Michael Neal, Richard Chatterjee, Ola Kolade and Jade Appleton

A meeting of the **Planning Committee** which you are hereby summoned to attend, will be held on **Thursday, 9 September 2021** at **6.00 pm** in **Council Chamber, Town Hall, Katharine Street, Croydon CR0 1NX**

ASMAT HUSSAIN Executive Director of Resources and Monitoring Officer (Interim) London Borough of Croydon Bernard Weatherill House 8 Mint Walk, Croydon CR0 1EA Michelle Ossei-Gerning 020 8726 6000 x84246 michelle.gerning@croydon.gov.uk www.croydon.gov.uk/meetings Wednesday, 1 September 2021

www.croydon.gov.uk

Members of the public are welcome to attend this meeting, however we recommend that you watch the meeting remotely via the following link: <u>https://civico.net/croydon/meetings/13077</u>

If you would like to attend in person please note that spaces are extremely limited and are allocated on a first come first served basis. If you would like to attend in person please email <u>democratic.services@croydon.gov.uk</u> by 5pm the working day prior to the meeting to register your interest.

If you would like to record the meeting, we ask that you read the guidance on the recording of public meetings here before attending. To register a request to speak, please either e-mail

Delivering for Croydon

<u>Democratic.Services@croydon.gov.uk</u> or phone the number above by 4pm on the Tuesday before the meeting.

The agenda papers for all Council meetings are available on the Council website <u>www.croydon.gov.uk/meetings</u>

If you require any assistance, please contact Michelle Ossei-Gerning 020 8726 6000 x84246 as detailed above.

AGENDA – PART A

1. Apologies for absence

To receive any apologies for absence from any members of the Committee.

2. Minutes of Previous Meeting (Pages 5 - 20)

To approve the minutes of the meetings held on Thursday 15 July 2021, Thursday 29 July 2021 and Thursday 26 August 2021 as an accurate record.

3. Disclosure of Interest

In accordance with the Council's Code of Conduct and the statutory provisions of the Localism Act, Members and co-opted Members of the Council are reminded that it is a requirement to register disclosable pecuniary interests (DPIs) and gifts and hospitality to the value of which exceeds £50 or multiple gifts and/or instances of hospitality with a cumulative value of £50 or more when received from a single donor within a rolling twelve month period. In addition, Members and co-opted Members are reminded that unless their disclosable pecuniary interest is registered on the register of interests or is the subject of a pending notification to the Monitoring Officer, they are required to disclose those disclosable pecuniary interests at the meeting. This should be done by completing the Disclosure of Interest form and handing it to the Democratic Services representative at the start of the meeting. The Chair will then invite Members to make their disclosure orally at the commencement of Agenda item 3. Completed disclosure forms will be provided to the Monitoring Officer for inclusion on the Register of Members' Interests.

4. Urgent Business (if any)

To receive notice of any business not on the agenda which in the opinion of the Chair, by reason of special circumstances, be considered as a matter of urgency.

5. **Development presentations** (Pages 21 - 22)

To receive the following presentations on a proposed development:

There are none.

6. **Planning applications for decision** (Pages 23 - 26)

To consider the accompanying reports by the Director of Planning & Strategic Transport:

6.1 21/00493/FUL Morris House, 2 Bensham Lane, Croydon, CR0 2RQ (Pages 27 - 72)

Demolition of the existing buildings and erection of 11 storey building to provide 60 new homes, commercial floorspace (Use Classes E(g) (ii) and (iii), F1, F2), and associated landscaping, access, car and cycle parking.

Ward: Broad Green Recommendation: Grant permission

7. Items referred by Planning Sub-Committee

To consider any item(s) referred by a previous meeting of the Planning Sub-Committee to this Committee for consideration and determination:

There are none.

8. Other planning matters (Pages 73 - 74)

To consider the accompanying report by the Director of Planning & Strategic Transport:

8.1 Weekly Planning Decision (Pages 75 - 126)

Attached is the list of Delegated and Planning Committee/Sub-Committee decisions taken between 16 August 2021 and 27 August 2021.

9. Exclusion of the Press & Public

The following motion is to be moved and seconded where it is proposed to exclude the press and public from the remainder of a meeting:

"That, under Section 100A(4) of the Local Government Act, 1972, the press and public be excluded from the meeting for the following items of business on the grounds that it involves the likely disclosure of exempt information falling within those paragraphs indicated in Part 1 of Schedule 12A of the Local Government Act 1972, as amended."

Agenda Item 2

Planning Committee

Meeting of Croydon's Planning Committee held on Thursday, 15 July 2021 at 6.30 pm in Council Chamber, Town Hall, Katharine Street, Croydon CR0 1NX

This meeting was Webcast – and is available to view via the Council's Web Site

MINUTES

Present:Councillor Chris Clark (Chair);
Councillor Leila Ben-Hassel (Vice-Chair);
Councillors Joy Prince, Clive Fraser, Humayun Kabir, Jamie Audsley,
Scott Roche, Ian Parker and Michael Neal (In place of Lynne Hale)

Also

- Present: Councillors Luke Clancy and Stuart King
- Apologies: Councillor Gareth Streeter

PART A

82/21 Minutes of Previous Meeting

RESOLVED that the minutes of the meeting held on Thursday 1 July 2021 be signed as a correct record.

83/21 **Disclosure of Interest**

There were no disclosures of a pecuniary interest not already registered.

84/21 Urgent Business (if any)

There was none.

85/21 **Development presentations**

86/21 21/02453/PRE 121 Canterbury Road, Croydon, CR0 3HH

Demolition of buildings and erection of a building with heights ranging between four and eight storeys to provide 93 residential units. Associated parking and landscaping, along with a public footway/cycle route through the site.

Ward: Broad Green

Clara Blagden from Iceni Projects (Planning Consultant), Nick Lawrence from Aitch Group (Applicant), Chris Levett from DLA Architecture (Architect), Oliver Mckay from Studio Bosk (Landscape Architect), Ian McKenna from Hollis (Daylight/Sunlight Consultant) and Lucy Williams from Iceni Projects (Townscape) all attended to give a presentation and respond to Members' questions and issues raised for further consideration prior to submission of a planning application.

The main issues raised at this meeting were as follows:

Residential redevelopment of site – Members addressed the importance of making the most of sites was noted though developments needed to be responsive to context and of a certain quality, although the improvements over the existing building were noted.

Height – There was a mixed response from Members to the massing of the scheme; some members suggested that 8 storeys was too high, with the massing at the front being prominent and would be the tallest building in the area. Some Members suggested that the massing was acceptable given corner and gateway of the site. The improvements since the Place Review Panel comments were noted. Further analysis or justification could be helpful as some Members suggested that the massing could be acceptable if there was a high quality design and appearance, and delivered good levels of affordable housing and cycling and pedestrian improvements.

Design – The Committee suggested that the architectural design and integration of different parts of the buildings could be further developed and could match the quality of a gateway site and should add to the local area with further work suggested especially around materiality, street level and detail.

- Active frontages needed to be carefully considered and other uses such as a café, health centre or other active uses were suggested. The community use rooms welcomed by Members.
- The scheme should provide for fully accessible units and meet the London Plan standards in this respect.
- There was a discussion around how balconies and winter gardens would work in practice, especially in terms of maintenance.
- The security and the importance of defensible space was highlighted by Members specifically at ground floor level and also the security of the deck access areas.
- The importance of biodiversity and having a good urban greening factor as possible being achieved was discussed.
- Members suggested that it was important to ensure cycle storage was at sufficient numbers and appropriately designed; as well as the importance of meeting air quality standards which was highlighted given the site's context, and electric vehicle charging points should also be provided including for disabled bays.

Affordable housing provision – The delivery of affordable housing was noted to be of significant importance and should meet policy requirements of

at least 30% (60:40 split) as a minimum and should deliver true social rent levels. Also the importance of having a registered provider on board at this stage reinforced to ensure needs were met and further design changes were not needed.

Cycle – Cycle and pedestrian route was generally welcomed by Members and the segregated design was considered appropriate, though further work suggested around the integration of this route into the wider network and future improvements in the local area and to clarify maintenance proposals. Additionally, the Lombard roundabout improvements for cycling/pedestrian users was advocated for, especially given heavy use with three local schools and significant development in the immediate area. A proposal for a "Cambridge style" roundabout was discussed although it was noted this would require TfL approval given the status of the road network.

Other – Members addressed the importance of consultation with local residents, businesses and community groups and to engage as helpfully as responsible to generate a community response to the emerging design.

Ward Councillor Stuart King addressed to the Committee his local viewpoints of the application.

The presentation was welcomed with the opportunity to provide feedback which was helpful by Members and it was welcomed that the scheme would be encouraged to come forward, responding to the issues raised.

The Chair thanked the developers for their presentation.

87/21 Planning applications for decision

There was nine Members present during this Committee meeting, as outlined above. The voting therefore was recorded to reflect the nine Members present and not ten Members as mentioned on the webcast.

88/21 20/05575/FUL 16 Smitham Downs Road, Purley CR8 4NB

Demolition of existing dwelling, erection of a 3/4 storey building comprising 9 flats with basement car parking, landscaping and amenity space.

Ward: Purley and Woodcote

The officers presented details of the planning application and responded to questions for clarification.

Mr Devendra Paramasvaran spoke in objection to the application.

The Committee deliberated on the application presentation heard before them having heard all the speakers who addressed the Committee, and in turn addressed their view on the matter.

The substantive motion to **GRANT** the application based on the officer's recommendation was proposed by Councillor Clive Fraser. This motion was not seconded.

Councillor Humayan Kabir proposed a motion to **DEFER** the application on the grounds of the proposed brickwork being out of keeping with the character of the area; the pinch point to the neighbouring properties; and for improved security of amenity space and play space and amount/levels of amenity space. This was seconded by Councillor Lelia Ben-Hassel.

The motion to defer was taken to a vote and carried with seven Members voting in favour and two Members abstained their vote.

The Committee **RESOLVED** to **DEFER** the application for the development at 16 Smitham Downs Road, Purley, CR8 4NB.

89/21 **20/05370/FUL 5 Smitham Downs Road, Purley**

Demolition of existing dwelling, the construction of a part 4/part 5 storey residential building accommodating 20 flats, all together with vehicular accesses from Smitham Downs Road and The Vale, vehicle and cycle parking, refuse provision and associated hard and soft landscaping.

Ward: Coulsdon Town

The officers presented details of the planning application and responded to questions for clarification.

Ms Alexandra Collins spoke in objection to the application.

Mr Andy Hollins the applicant's agent spoke in support of the application.

The referring Ward Member Councillor Luke Clancy spoke at committee against the application.

The Committee deliberated on the application presentation heard before them having heard all the speakers who addressed the Committee, and in turn addressed their view on the matter.

The substantive motion to **GRANT** the application based on the officer's recommendation was not supported by the Committee.

Councillor Ian Parker proposed a motion to **REFUSE** the application on the grounds of height, size and massing creating an overdevelopment form which is out of character in the area; lighting impact on neighbours and the quality of

accommodation to specific units for future occupiers regarding amenity space sizes. This was seconded by Councillor Scott Roche.

The motion to refuse was taken to a vote and carried with eight Members voting in favour and one Member abstained their vote.

The Committee **RESOLVED** to **REFUSE** the application for the development at 5 Smitham Downs Road, Purley.

90/21 Items referred by Planning Sub-Committee

There were none.

91/21 Other planning matters

92/21 Weekly Planning Decisions

The report was received for information.

The meeting ended at 9.40 pm

Signed: Date: This page is intentionally left blank

Planning Committee

Meeting of Croydon Council's Planning Committee held on Thursday, 29 July 2021 at 6.02pm in Council Chamber, Town Hall, Katharine Street, Croydon CR0 1NX

This meeting was Webcast – and is available to view via the Council's Web Site

MINUTES

Present:Councillor Chris Clark (Chair);
Councillor Leila Ben-Hassel (Vice-Chair);
Councillors Joy Prince, Clive Fraser, Humayun Kabir, Jamie Audsley,
Gareth Streeter, Ian Parker, Michael Neal (In place of Lynne Hale) and
Richard Chatterjee (In place of Scott Roche)

Also

- Present: Councillors Luke Clancy and Lynne Hale
- Apologies: Councillor Humayun Kabir for lateness

PART A

93/21 Minutes of Previous Meeting

The Committee agreed to consider the minutes to the meeting held on Thursday 15 July at the next meeting.

94/21 **Disclosure of Interest**

There were no disclosures of a pecuniary interest not already registered.

95/21 Urgent Business (if any)

There was none.

96/21 **Development presentations**

There were none.

- 97/21 **Planning applications for decision**
- 98/21 20/01397/FUL 1-3 South Drive, Coulsdon, CR5 2BJ

Demolition of existing buildings, and erection of a part 5, part 6 storey (plus lower ground floor) block of flats and associated car parking, cycle parking, bin storage and landscaping.

Ward: Coulsdon Town

The officers presented details of the planning application.

Councillor Humayun Kabir (having already given apologies for lateness) attended the meeting during the presentation of the planning application at 6:10pm. In accordance with the Council's Constitution, the Chair informed the Committee that Councillor Kabir would not take part in the vote on this application as he was not present at the start, and took no part in this item.

Following the presentation, officers responded to questions for clarification.

Mr Ronald Jones spoke against the application.

Ms Natalie Gentry and Mr Steve Nunn, spoke on behalf of the applicant in support of the application.

The referring Ward Member Councillor Luke Clancy spoke against the application.

The Committee deliberated on the application presentation heard before them having heard all the speakers who addressed the Committee, and in turn addressed their view on the matter.

The substantive motion to **GRANT** the application based on the officer's recommendation was proposed by Councillor Clive Fraser. This was not supported.

Councillor Leila Ben-Hassel proposed for a motion to **REFUSE** the application on the grounds of height, size and mass resulting in an overdevelopment of the site; and intrusion and overlooking causing impact on neighbouring properties. This was seconded by Councillor Ian Parker.

The motion to refuse was taken to a vote and carried with eight Members voting in favour and one Member voting against.

The Committee **RESOLVED** to **REFUSE** the application for the development at 1-3 South Drive, Coulsdon, CR5 2BJ.

99/21 21/00338/FUL 116 Reddown Road Coulsdon CR5 1AL

Demolition of existing dwelling and erection of two 3 storey terraced blocks comprising 8 3 bedroom dwelling houses with associated access, 8 parking

spaces, cycle storage and refuse store at 116 Reddown Road, Coulsdon, CR5 1AL.

Ward: Coulsdon Town

The officers presented details of the planning application and responded to questions for clarification.

Ms Maureen Levy spoke against the application.

Mr Chris Moore spoke on behalf of the applicant's agent, spoke in support of the application.

The referring Ward Member Councillor Luke Clancy spoke against the application.

The Committee deliberated on the application presentation heard before them having heard all the speakers who addressed the Committee, and in turn addressed their view on the matter.

Councillor Leila Ben-Hassel proposed for the hard and soft landscape condition to be reworded for the maximum permeable pavement to be used on hard areas.

The substantive motion to **GRANT** the application based on the officer's recommendation inclusive of the amended conditions was proposed by Councillor Clive Fraser. This was seconded by Councillor Humayun Kabir.

The motion to approve was taken to a vote and carried with six Members voting in favour and four Members voting against.

The Committee **RESOLVED** to **GRANT** the application for the development at 116 Reddown Road Coulsdon CR5 1AL.

At 8:16pm the Committee adjourned the meeting for a short break. At 8:23pm the Committee resumed the meeting.

100/21 21/01619/FUL 158 Purley Downs Road, South Croydon CR2 0RF

Demolition of existing dwelling and garage and erection of two 3-storey buildings, comprising of 7 residential units with associated parking, cycle, refuse storage and landscaping.

Ward: Sanderstead

The officers presented details of the planning application and responded to questions for clarification.

Mr Tom Standish spoke against the application.

Mr Arjun Singh spoke on behalf of the applicant in support of the application.

Ward Member Councillor Lynne Hale spoke on behalf of the referring Ward Member Councillor Yvette Hopley against the application.

Officers advised the Committee of some inaccuracies within paragraph 8.37 of the report. The corrections were outlined as below:

- Policy DM10.6 seeks to protect the first 10m of outdoor private garden space to property no.160 Purley Downs Road and no.1 North Downs.
- Relationship of the windows in the rear elevation to the amenity space is no different to other nearby property, and the rear elevation is less deep to property no.1 North Downs existing rear elevation, therefore no detrimental impact to neighbours of overlooking.
- Overbearing impact is protected close to the rear boundary.

The Committee deliberated on the application presentation heard before them having heard all the speakers who addressed the Committee, and in turn addressed their view on the matter.

Councillor Chris Clark proposed for a condition for details of the finished land levels of the proposed dwellings and levels of amenity spaces and roots throughout the sites are to be submitted for approval; and an amendment to condition 13 of the landscaping condition to require details to be agreed including boundary treatments to ensure privacy to the neighbouring properties and semi-mature planting to replace the hedge to the front of site.

The substantive motion to **GRANT** the application based on the officer's recommendation inclusive of the additional conditions was proposed by Councillor Clive Fraser. This was seconded by Councillor Joy Prince.

The motion to approve was taken to a vote with five Members voting in favour and five Member voting against. The Chair used his casting vote and voted in favour of the substantive motion.

The Committee **RESOLVED** to **GRANT** the application for the development at 158 Purley Downs Road, South Croydon CR2 0RF.

At 9:30pm the Planning Committee adjourned the meeting for a short break due to a disruption in the Town Hall Chambers.

At 9:36pm the Planning Committee resumed the meeting.

Due to technical issues, at 9:39pm the Planning Committee adjourned the meeting. At 9:53pm the Planning Committee resumed the meeting.

At 9:54 in accordance with section 6.8 in Part 4K of the Planning and Planning Sub-Committee Procedure of the Constitution, the Chair proposed the motion to suspend the guillotine and this was unanimously agreed by Members of the Committee. The motion to suspend the guillotine was put forward to the vote and was unanimously approved.

At 9:58pm the Planning Committee adjourned the meeting. At 10:01pm the Planning Committee resumed the meeting.

101/21 20/04128/FUL 22 Hartley Down Purley CR8 4EA

Demolition of the existing dwelling and erection of a three storey building containing 7 flats.

Ward: Purley and Woodcote

The officers presented details of the planning application and responded to questions for clarification.

Ms Michelle Parmenter spoke against the application.

Mr Pierre Lombarrd spoke on behalf of the applicant in support of the application.

The Committee deliberated on the application presentation heard before them having heard all the speakers who addressed the Committee, and in turn addressed their view on the matter.

The substantive motion to **GRANT** the application based on the officer's recommendation was proposed by Councillor Humayun Kabir. This was seconded by Councillor Jamie Audsley.

The motion to approve was taken to a vote and carried with six Members voting in favour and four Members voting against.

The Committee **RESOLVED** to **GRANT** the application for the development at 22 Hartley Down Purley CR8 4EA.

102/21 Items referred by Planning Sub-Committee

There were none.

103/21 **Other planning matters**

104/21 Weekly Planning Decisions

This report was received for information.

The meeting ended at 10.39 pm

Signed:

.....

Date:

Planning Committee

Meeting of Croydon's Planning Committee held on Thursday, 26 August 2021 at 6.40 pm in Council Chamber, Town Hall, Katharine Street, Croydon CR0 1NX

This meeting was Webcast - and is available to view via the Council's Web Site

MINUTES

Present:Councillor Chris Clark (Chair);
Councillor Leila Ben-Hassel (Vice-Chair);
Councillors Joy Prince, Clive Fraser, Jamie Audsley, Gareth Streeter,
Ian Parker, Lynne Hale, Andrew Pelling (In place of Humayun Kabir) and
Richard Chatterjee (In place of Scott Roche)

PART A

105/21 Minutes of Previous Meeting

The Committee agreed to consider the late minutes received for the meetings held on Thursday 15 July 2021 and Thursday 29 July 2021 at the next meeting.

106/21 Disclosure of Interest

There were no disclosures of a pecuniary interest not already registered.

107/21 Urgent Business (if any)

There was none.

108/21 **Development presentations**

There were none.

109/21 Planning applications for decision

110/21 20/05575/FUL 16 Smitham Downs Road, Purley CR8 4NB

Demolition of existing dwelling, erection of a 3/4 storey building comprising 9 flats with basement car parking, landscaping and amenity space.

Ward: Purley and Woodcote

The officers presented details of the planning application and responded to questions for clarification.

The local residents provided a written statement in objection to the application. This was read out by the Committee clerk.

Mr Charles Browne-Cole, the applicant's agent spoke in support of the application.

The Committee deliberated on the application presentation heard before them having heard all the speakers who addressed the Committee, and in turn addressed their view on the matter.

The substantive motion to **GRANT** the application based on the officer's recommendation was proposed by Councillor Leila Ben-Hassel. This was seconded by Councillor Jamie Audsley.

The motion to approve was taken to a vote and carried with six Members voting in favour and four Members voting against.

The Committee **RESOLVED** to **GRANT** the application for the development at 16 Smitham Downs Road, Purley, CR8 4NB.

111/21 **20/06224/FUL 922 - 930 Purley Way, Purley, CR8 2JL**

Demolition of existing 5 residential dwellings and erection of residential development formed of 3 blocks of flats ranging from 6 - 10 storey's comprising 141 flats with associated land level alterations, landscaping, access, cycle and car parking.

Ward: Purley and Woodcote

The officers presented details of the planning application and responded to questions for clarification.

Miss Isobel McGeever, the applicant's agent, spoke in support of the application.

The Committee deliberated on the application presentation heard before them having heard all the speakers who addressed the Committee, and in turn addressed their view on the matter.

The substantive motion to **GRANT** the application based on the officer's recommendation was proposed by Councillor Leila Ben-Hassel. This was seconded by Councillor Clive Fraser.

The motion to approve was taken to a vote and carried with six Members voting in favour and four Members voting against.

The Committee **RESOLVED** to **GRANT** the application for the development at 922-930 Purley Way, Purley, CR8 2JL.

112/21 Items referred by Planning Sub-Committee

There were none.

.....

113/21 **Other planning matters**

114/21 Weekly Planning Decisions

The report was received for information.

The meeting ended at 9pm

Signed:	

Date:

This page is intentionally left blank

PLANNING COMMITTEE AGENDA

PART 5: Development Presentations

1 INTRODUCTION

- 1.1 This part of the agenda is for the committee to receive presentations on proposed developments, including when they are at the pre-application stage.
- 1.2 Although the reports are set out in a particular order on the agenda, the Chair may reorder the agenda on the night. Therefore, if you wish to be present for a particular application, you need to be at the meeting from the beginning.
- 1.3 The following information and advice applies to all those reports.

2 ADVICE TO MEMBERS

- 2.1 These proposed developments are being reported to committee to enable members of the committee to view them at an early stage and to comment upon them. They do not constitute applications for planning permission at this stage and any comments made are provisional and subject to full consideration of any subsequent application and the comments received as a result of consultation, publicity and notification.
- 2.2 Members will need to pay careful attention to the probity rules around predisposition, predetermination and bias (set out in the Planning Code of Good Practice Part 5.G of the Council's Constitution). Failure to do so may mean that the Councillor will need to withdraw from the meeting for any subsequent application when it is considered.

3 FURTHER INFORMATION

3.1 Members are informed that any relevant material received since the publication of this part of the agenda, concerning items on it, will be reported to the Committee in an Addendum Update Report.

4 PUBLIC SPEAKING

4.1 The Council's constitution only provides for public speaking rights for those applications being reported to Committee in the "Planning Applications for Decision" part of the agenda. Therefore reports on this part of the agenda do not attract public speaking rights.

5 BACKGROUND DOCUMENTS

5.1 For further information about the background papers used in the drafting of the reports in part 8 contact Mr P Mills (020 8760 5419).

6 **RECOMMENDATION**

6.1 The Committee is not required to make any decisions with respect to the reports on this part of the agenda. The attached reports are presented as background information.

This page is intentionally left blank

Agenda Item 6

PLANNING COMMITTEE AGENDA

PART 6: Planning Applications for Decision

1 INTRODUCTION

- 1.1 In this part of the agenda are reports on planning applications for determination by the Planning Committee.
- 1.2 Although the reports are set out in a particular order on the agenda, the Chair may reorder the agenda on the night. Therefore, if you wish to be present for a particular application, you need to be at the meeting from the beginning.
- 1.3 Any item that is on the agenda because it has been referred by a Ward Member, GLA Member, MP or Resident Association and none of the person(s)/organisation(s) or their representative(s) have registered their attendance at the Town Hall in accordance with the Council's Constitution (paragraph 3.8 of Part 4K Planning and Planning Sub-Committee Procedure Rules) the item will be reverted to the Director of Planning and Strategic Transport to deal with under delegated powers and not be considered by the committee.
- 1.4 The following information and advice applies to all reports in this part of the agenda.

2 MATERIAL PLANNING CONSIDERATIONS

- 2.1 The Committee is required to consider planning applications against the development plan and other material planning considerations.
- 2.2 The development plan is:
 - the London Plan (consolidated with Alterations since 2011)
 - the Croydon Local Plan (February 2018)
 - the South London Waste Plan (March 2012)
- 2.3 Decisions must be taken in accordance with section 70(2) of the Town and Country Planning Act 1990 and section 38(6) of the Planning and Compulsory Purchase Act 2004. Section 70(2) of the Town and Country Planning Act 1990 requires the Committee to have regard to the provisions of the Development Plan, so far as material to the application; any local finance considerations, so far as material to the application; and other material considerations. Section 38(6) of the Planning and Compulsory Purchase Act 2004 requires the Committee to make its determination in accordance with the Development Plan unless material planning considerations support a different decision being taken. Whilst third party representations are regarded as material planning consideration, irrespective of the number of third party representations received, remains the extent to which planning proposals comply with the Development Plan.
- 2.4 Under Section 66 of the Planning (Listed Buildings and Conservation Areas) Act 1990, in considering whether to grant planning permission for development which affects listed buildings or their settings, the local planning authority must have special regard to the desirability of preserving the building or its setting or any features of architectural or historic interest it possesses.

- 2.5 Under Section 72 of the Planning (Listed Buildings and Conservation Areas) Act 1990, in considering whether to grant planning permission for development which affects a conservation area, the local planning authority must pay special attention to the desirability of preserving or enhancing the character or appearance of the conservation area.
- 2.6 Under Section 197 of the Town and Country Planning Act 1990, in considering whether to grant planning permission for any development, the local planning authority must ensure, whenever it is appropriate, that adequate provision is made, by the imposition of conditions, for the preservation or planting of trees.
- 2.7 In accordance with Article 31 of the Development Management Procedure Order 2010, Members are invited to agree the recommendations set out in the reports, which have been made on the basis of the analysis of the scheme set out in each report. This analysis has been undertaken on the balance of the policies and any other material considerations set out in the individual reports.
- 2.8 Members are reminded that other areas of legislation covers many aspects of the development process and therefore do not need to be considered as part of determining a planning application. The most common examples are:
 - **Building Regulations** deal with structural integrity of buildings, the physical performance of buildings in terms of their consumption of energy, means of escape in case of fire, access to buildings by the Fire Brigade to fight fires etc.
 - Works within the highway are controlled by Highways Legislation.
 - Environmental Health covers a range of issues including public nuisance, food safety, licensing, pollution control etc.
 - Works on or close to the boundary are covered by the Party Wall Act.
 - **Covenants and private rights** over land are enforced separately from planning and should not be taken into account.

3 ROLE OF THE COMMITTEE MEMBERS

- 3.1 The role of Members of the Planning Committee is to make planning decisions on applications presented to the Committee openly, impartially, with sound judgement and for sound planning reasons. In doing so Members should have familiarised themselves with Part 5D of the Council's Constitution 'The Planning Code of Good Practice'. Members should also seek to attend relevant training and briefing sessions organised from time to time for Members.
- 3.2 Members are to exercise their responsibilities with regard to the interests of the London Borough of Croydon as a whole rather than with regard to their particular Ward's interest and issues.

4. THE ROLE OF THE CHAIR

- 4.1 The Chair of the Planning Committee is responsible for the good and orderly running of Planning Committee meetings. The Chair aims to ensure, with the assistance of officers where necessary, that the meeting is run in accordance with the provisions set out in the Council's Constitution and particularly Part 4K of the Constitution 'Planning and Planning Sub-Committee Procedure Rules'. The Chair's most visible responsibility is to ensure that the business of the meeting is conducted effectively and efficiently.
- 4.2 The Chair has discretion in the interests of natural justice to vary the public speaking rules where there is good reason to do so and such reasons will be minuted.

- 4.3 The Chair is also charged with ensuring that the general rules of debate are adhered to (e.g. Members should not speak over each other) and that the debate remains centred on relevant planning considerations.
- 4.4 Notwithstanding the fact that the Chair of the Committee has the above responsibilities, it should be noted that the Chair is a full member of the Committee who is able to take part in debates and vote on items in the same way as any other Member of the Committee. This includes the ability to propose or second motions. It also means that the Chair is entitled to express their views in relation to the applications before the Committee in the same way that other Members of the Committee are so entitled and subject to the same rules set out in the Council's constitution and particularly Planning Code of Good Practice.

5. PROVISION OF INFRASTRUCTURE

- 5.1 In accordance with Policy 8.3 of the London Plan (2011) the Mayor of London has introduced a London wide Community Infrastructure Levy (CIL) to fund Crossrail. Similarly, Croydon CIL is now payable. These would be paid on the commencement of the development. Croydon CIL provides an income stream to the Council to fund the provision of the following types of infrastructure:
 - i. Education facilities
 - ii. Health care facilities
 - iii. Projects listed in the Connected Croydon Delivery Programme
 - iv. Public open space
 - v. Public sports and leisure
 - vi. Community facilities
- 5.2 Other forms of necessary infrastructure (as defined in the CIL Regulations) and any mitigation of the development that is necessary will be secured through A S106 agreement. Where these are necessary, it will be explained and specified in the agenda reports.

6. FURTHER INFORMATION

6.1 Members are informed that any relevant material received since the publication of this part of the agenda, concerning items on it, will be reported to the Committee in an Addendum Update Report.

7. PUBLIC SPEAKING

7.1 The Council's constitution allows for public speaking on these items in accordance with the rules set out in the constitution and the Chair's discretion.

8. BACKGROUND DOCUMENTS

8.1 The background papers used in the drafting of the reports in part 6 are generally the planning application file containing the application documents and correspondence associated with the application. Contact Mr P Mills (020 8760 5419) for further information. The submitted planning application documents (but not representations and consultation responses) can be viewed online from the Public Access Planning Register on the Council website at http://publicaccess.croydon.gov.uk/online-applications. Click on the link or copy it into an internet browser and go to the page, then enter the planning application number in the search box to access the application.

9. **RECOMMENDATION**

9.1 The Committee to take any decisions recommended in the attached reports.

Page 25

This page is intentionally left blank



Page 27

Scale 1 : 200	N
Legend	
Site Boundary	

 18/01/2021
 AL
 AP

 Date
 Dr
 Ap
 P01 Planning Rev Description

Revisions

4th Floor, 30 Millbank, London SW1P 4DU T: +44(0)207 401 4100 E: info@astudio.co.uk www.astudio.co.uk



Project Bensham Lane 2 Bensham Lane, Croydon

Drawing name Site

Site Location Plan - Existing

Drawing number Drawing number

BEN-AST-XX-AXX-DR-A-010000

Project

Orig

Zone

Location

Type

Rev

Scale

Format

As indicated

A1

Project number

Drawing Status

Suitability

Rev

20004

Planning

So

Point

Disclaimer:

This drawing is to be read in conjunction with all related drawings. Do not scale from this drawing. All dimensions must be checked and verified on site before commencing any work or producing shop drawings. The originator should be notified immediately of any discrepancy. This drawing is copyright and remains the property of and Astudio Architecture.

This page is intentionally left blank

PLANNING COMMITTEE AGENDA

9th September 2021

PART 6: Planning Applications for Decision

Item 6.1

1 SUMMARY OF APPLICATION DETAILS

21/00493/FUL			
Morris House, 2 Bensham Lane, Croydon, CR0 2RQ			
Broad Green			
Demolition of the existing buildings and erection of 11 storey			
building to provide 60 new homes, commercial floorspace			
(Use Classes E(g) (ii) and (iii), F1, F2), and associated			
landscaping, access, car and cycle parking			
See Appendix 1			
The Oakwood Group			
Christopher Grace			

	1 bed	2 bed	3 bed
Existing	0	0	0
Proposed flats (Private)	12 (2 person)	5 (3/4 person)	12 (5/6 person)
Proposed flats (London Affordable Rent)	3	13	2
Proposed flats (shared ownership)	6	7	0
Totals	21	25	14

Type of floorspace	Existing Floorspace	Proposed Floorspace	Net gain/loss	
Residential	0sqm	500sqm	500sqm	
Commercial	1,059sqm	347sqm	-712sqm	
Number of car parking spaces		Number of cycle parking spaces		
4 (3 blue badge and 1 car club)		120		

1.1 This application is being reported to Planning Committee because objections above the threshold in the Committee Consideration Criteria have been received.

2 BACKGROUND

- 2.1 An earlier iteration of this proposal was presented to the Place Review Panel (PRP) in October 2020. The main issues raised by the Panel were:
 - The Panel generally gave some support for the scheme which at the time was presented as seeking to provide 100% affordable accommodation. However they noted there is a risk of creating a social housing enclave,

potential to provide some different tenures in order to create mixed and balance communities.

- The Panel advocate the simplification of the massing and volumes and encouraged the applicant to focus more on the ground floor condition and public realm. Not satisfied with the approach to parking, public realm and communal amenity. The location of the refuse store and parking could have a negative impact on the street scene. The development should be designed around the public realm, rather than the other way around. The current plan form fragments the landscape and public realm into small, unusable pockets. These spaces feel leftover and would be poor quality.
- There could be greater modulation of height, particularly at the Western corner. The Southern corner could be reinforced with additional height, the North- Eastern edge becoming lower to give a more sensitive transition to the 2 storey housing. The prominent corner should be the focal point of the scheme. The proposal should celebrate the residential entrance. The Panel noted that introducing a second core would give greater flexibility in terms of volume and height. The internal layout creates long corridors which do not have a lot of natural light.
- The applicant should test an option where the scheme reinforces the building line to Bensham Lane, rather than aligning with the Southern Boundary. A consolidated communal amenity space could then be formed to the south of the building. Parking could either be provided to the side of the building or along Bensham Lane.
- The applicant needs to have a clearer idea of what uses will occupy the ground floor. B1c, B2, B8 and D1 are not interchangeable and the use should be defined before the design is developed further. It offers no proper servicing access and no yard space. The glazed curtain wall treatment would not be appropriate for certain uses. Concerned at the division into 2 commercial spaces. The rear commercial space doesn't work well as it has little street presence or legibility.
- Concerns at the overall amount of amenity space and its usability; that the amenity space at high level is broken down into several smaller terraces. Given there will be up to 50 children in this development, the Applicant should seriously consider how high quality play can be incorporated at ground floor level.
- The applicants should engage with the neighbours to the South to see if there is any opportunity to develop a strategy for shared public spaces between the two developments
- The Panel stated that the internal layout creates long corridors which do not have a lot of natural light. Angled balcony on the North-East corner on Floors 1-3 are quite deep and may affect the quality of light to adjoining units.

2.2 An earlier iteration of this proposal was presented to the Planning Committee at pre-application stage on 17th December 2020 (19/05846/PRE). The main issues raised were as follows:

Use:

- The members expressed concern over the use of the commercial element on the ground floor being empty. The applicants informed that they would provide a flexible use ie: commercial/community space.
- Members supported the commercial/community use and the rationale for it, particularly in support for a nursery provision and how the open space provide for young people. Comments were made around support for the existing commercial premises

Height:

 Mixed views by Members on the height and place specific policy, some Members expressed support on the increased height against the policy due to the affordable housing offer, other Members expressed their concern about the height and that policy should be adhered to in regardless to the affordable offer as it was not justified. There were comments relating to the extent of which the Place Review Panel had an independent role in taking a view on the height which would be different to the policy context outlined in the Councils local plan.

Design:

• Members raised concern about the design having a top, middle and bottom expression working in particular with regards to the balconies.

Materials:

• Members expressed concerns regarding the materials and how they might appear during different times of the year such as on a winter day.

Shade:

• Members raised issue around the shading effect of the building.

External areas:

- Open space and play provision within the scheme was discussed and Members focused on the affordable element. To explore the play and communal space design further and whether it was publicly accessible. There was concerns from Members for the concept of a pocket park at the front of the building, the execution of it and the design, and also accommodating provision for disabled parking spaces.
- There were concerns made around the other public spaces around the building beyond the play space and how the public realm works at the ground and on place making objectives. Comments were made regarding the landscaping particularly around the play space and the long term maintenance of that space.

Servicing:

• Members raised concerns with how the servicing of the building was to run.

Privacy:

• Members were raised in relation to the privacy on the balconies, there was a suggestion for storage on the balconies as part of the design

Accessible Provision:

• There was Members support for the 10% accessible units, though there was a steer from Members that the opportunity to increase that provision should be explored

Standard of Accommodation:

• There were concerns made around sufficient storage for the units for occupation

Affordable Housing:

• Members raised concerns on the affordable housing offer; the applicants informed that there was good momentum of 100% affordable provision, but the application was likely to seek a 50% provision.

Wind:

- There were also comments in regards to wind impacts.
- 2.3 Since the PRP and Committee the proposal has been further developed in consultation with officers and the above comments (where possible) have been addressed in amendments and additional justification provided for the scheme.

3 RECOMMENDATION

- 3.1 That the Planning Committee resolve to GRANT planning permission subject to:
 - A. Any direction by the London Mayor pursuant to the Mayor of London Order.
 - B. The prior completion of a 106 legal agreement to secure the following planning obligations
 - 1. Provision of 50% affordable housing (by habitable room) at 60% London Affordable Rent and 40% Shared Ownership
 - 2. Air quality contribution of £6.300
 - 3. Local employment and training strategy and financial contribution (construction phase £27,500 and operational phase £3,984)
 - 4. Carbon off-set contribution of £54,580
 - 5. Street tree and maintenance contribution of £4,840.00
 - 6. Sustainable transport contribution of £37,000
 - 7. 1 on site car club and 3 year car club memberships for future residential occupiers, 1 years membership for commercial operator
 - 8. Car parking permit free restriction for future residents
 - 9. Travel Plan and monitoring

- 10.Public realm improvements including pavement improvement works along Bensham Lane
- 11. Highway works to ensure safe ingress and egress including removal of redundant drop kerbs
- 12 Section 278 agreement
- 13. TV and digital mitigation
- 14. Retention of scheme architects (or suitably qualified alternative architect)
- 15. Public Art Strategy
- 16. Monitoring fees and payment of legal fees
- 17. Any other planning obligation(s) considered necessary by the Director of Planning and Strategic Transport
- 3.2 That the Director of Planning and Strategic Transport is delegated authority to negotiate the legal agreement indicated above.
- 3.3 That the Director of Planning and Strategic Transport has delegated authority to issue the planning permission and impose conditions and informative to secure the following matters;

Conditions

- 1) Commencement within 3 years
- 2) Built in accordance with approved plans

Pre-Commencement

- 3) Construction Logistics and Environmental Management Plan
- 4) Detailed Surface Water Drainage Scheme
- 5) Archaeology
- 6) Land contamination
- 7) Remediation Strategy
- 8) Wind analysis and mitigation measures outlined for landscaping scheme
- 9) Tree Protection to neighbouring sites
- 10) Piling (prior to specific works)
- 11) Thames Water (groundwater protection and upgrade of water supply infrastructure)

Prior to above ground works

- 12) Typical façade materials/detailing
- 13) Full external facing materials, including physical samples, panels on site and detailed drawings of design elements, windows (obscured glazed, blinds), doors.
- 14) Balcony and balustrading design (including those requiring additional wind mitigation owing to their location) and photovoltaics on roof
- 15) Fire requirements in respect to London Fire Brigade and final clarification of fire safety statement
- 16) Hard and Soft Landscaping details including boundary treatment of all Public Realm, communal amenity spaces and Children's Play Spaces
- 17) Biodiversity enchantment strategy including lighting design
- 18) Aviation warning lights, construction and on building
- 19) Public art

Prior to Occupation

- 20) Landscape and public realm management plan
- 21) Flues and Ventilation
- 22) Façade maintenance and cleaning strategy
- 23) Public realm and external building lighting (delivery)
- 24) Delivery and Servicing plan (residential and commercial)
- 25) Car Park management plan
- 26) Refuse storage and waste management plan (residential and commercial)
- 27) Details of Cycle Storage (residential and commercial)

<u>Compliance</u>

- 28) Restrict use of ground floor commercial unit to Class E (g) ii, iii, F1, F2 only (excluding church and place of worship)
- 29) Water use limits
- 30) Acoustic Survey, External Noise mitigation and Noise limits (plant)
- 31) Thermal Report
- 32) Hours of operation
- 33) Secured by design
- 34) Accessible Homes (M4) and lift provision
- 35) Step free access to all amenity spaces
- 36) Energy Statement
- 37) Whole life Carbon Assessment
- 38) Circular Economy Statement
- 39) 4 active electric vehicle charging points
- 40) In accordance with fire safety statement (other than details to be provided as part of condition 15)
- 41) In accordance with Air Quality assessment
- 42) Any other planning condition(s) considered necessary by the Director of Planning and Strategic Transport, and

Informatives

- 1) Granted subject to a Section 106 Agreement;
- 2) Community Infrastructure Levy;
- 3) Code of practice for Construction Sites;
- 4) Light pollution;
- 6) Requirement for ultra-low NOx boilers;
- 7) Thames Water informatives underground assets and public sewers;
- 8) Removal of site notices;
- 9) Any other informative(s) considered necessary by the Director of Planning and Strategic Transport.
- 3.4 That the Planning Committee confirms that it has had special regard to the desirability of preserving the settings of listed buildings and features of special architectural or historic interest as required by Section 66 of the Planning (Listed Buildings and Conservation Areas) Act 1990.

3.5 That, if by within 6 months of the planning committee meeting date, the legal agreement has not been completed, the Director of Planning and Strategic Transport has delegated authority to refuse planning permission.

4 PROPOSAL AND LOCATION DETAILS

Proposal



Image 1: Proposed CGI image of scheme from London Road (central building)

- 4.1 The proposal involves the demolition of the existing commercial building, introducing a mixed use development, providing an 11-storey block with commercial ground floor and 60 flats above within the Broad Green Ward identified by Policy DM36 of the Croydon Local Plan 2018 (CLP). The scheme would comprise as follows:
 - A 347sqm ground floor commercial use with basement plant Use Class E (f)(g) with employment for 12 people (based on floor area).
 - 10 floors to provide 60 new homes consisting of 21 one bedroom units, 25 two bedroom units and 14 three bedroom units.
 - 40% provision of family units for the private units.
 - 50% (per habitable room) affordable housing (31 flats) providing (58/41 tenure split between affordable rented and intermediate homes (62/38 habitable rooms).
 - The proposal would be car-free providing 4 wheelchair accessible car parking spaces only, 110 cycle spaces; new crossover access, remove the redundant crossovers and reinstate the pavement at these points.

- The proposal includes public realm and private amenity spaces rising from 4 to 11 storeys from north to south, stepping up three levels and including communal gardens on each.
- From the north, the foot print of the building would be set back from the front boundary line for two thirds of the site to provide parking area, landscaped garden, seating, communal area and improved public realm
- 4.2 Additional information has been provided since the planning application was originally submitted, as follows:
 - affordable housing clarification and discussions with Register Provider;
 - proposed uses to the commercial ground floor;
 - housing mix;
 - daylight and sunlight assessment;
 - new parking layout;
 - further public realm improvements;
 - increase in cycle provision following discussions with TfL;
 - details relating to the energy strategy/urban greening factor as requested by the GLA.
- 4.3 The proposed changes involved slight amendments and clarification and did not require the need for further neighbour consultation.

Site and Surroundings

4.4 The 0.1 hectare site lies on the east side of Bensham Lane, 71m north of London Road (A235) and 106m north of the District Centre. The site contains a single storey profiled cladded warehouse/commercial building located on an irregular shaped triangular area fronting Bensham Lane. The site has a wide pavement frontage with several drop kerbs many of which are redundant with servicing taking place directly off Bensham Lane. The building consists of a glazing merchant with small retail element, a mixture of ancillary A1 (shops) and B8 (storage or distribution) uses and is classified as within a Tier 4 Employment Area under the Croydon Local Plan.



Image 2: satellite aerial image with site outlined in red line

- 4.5 To the north of the site lies a shared vehicle access point to a previously light industrial site which is currently being redevelopment to provide 20 residential flats. Also north are two storey terrace houses facing Bensham Lane. Opposite the site to the west is an 8-storey block of flats falling to 3-storey and end of terrace two storey houses on the corner with Kelling Gardens. Adjoining to the south east and south are rear gardens to large detached two storey houses in Elmwood Road (nos.11,13,15) and communal gardens and car park to 9 storey Council block of flats and cottage houses (1-40 Darmouth House).
- 4.6 The site lies 850 metres walk from West Croydon Railway Station, is located within an Archaeological Priority area, an area of low risk surface and ground water flooding and has a Public Transport Accessibility Level of 5. Oshwal Grade II Listed Church Building is located on London Road approximately 300m away to the west of the site. The site is not located in a Conservation Area.

Planning History

4.7 The following planning history is relevant for this site:

2 Bensham Lane

19/05846/PRE: Demolition of existing single storey commercial building and construction of mixed development of commercial/residential use in a single block a maximum of 11 storey in height to provide 60 new homes and ground floor commercial floorspace with associated landscaping, new highway access and car/cycle parking as well as bin storage.

18/05505/PRE: Erection of a ten storey building comprising of 70 flats

97/01751/P: Alterations; use of part of warehouse for sale of golfing equipment. (Permission granted 25/09/1997)

4.8 The following planning history is relevant within the surrounding area:

Barnacle Works at Land rear of 2 Bensham Lane

19/02461/CONR: Planning permission granted for demolition of existing buildings and erection of 3no. replacement buildings ranging from 2 to 3 storeys in height comprising 20 residential dwellings plus associated car and cycle parking with hard and soft landscaping measures.

18/04537/FUL: Planning permission granted for demolition of existing buildings and erection of 3no. replacement buildings ranging from 2 to 3 storeys in height comprising 20 residential dwellings plus associated car and cycle parking with hard and soft landscaping measures (currently under construction).

1-40 Dartmouth House Elmwood Road

18/00250/FUL: Refurbishment and improvement works to the existing high and low rise residential blocks on the estate, including provision of storage areas, landscaping (with new play area) and car parking (currently under construction).

5 SUMMARY OF KEY REASONS FOR RECOMMENDATION

- The proposed development is in a sustainable location suitable for significant development on the edge of a District Centre, with good public transport accessibility and would increase employment opportunities and Council housing stock in area of mix character.
- The proposal constitutes a Departure from the local plan by virtue of being a tall building in an area which is not designated for tall buildings. For the reasons above and as expanded on in the "Considerations" section, the proposal is however considered to be appropriate and there are material considerations which outweigh the development plan.
- The development is a high quality design led scheme subject to detailing to be secured by planning conditions which would introduce an active frontage and enhanced public realm with clear justification for the height and form in maximising the site capabilities to provide an acceptable living and working environment for future occupiers.
- The development would provide 50% (per habitable room) affordable housing (31 flats of 60), with 18 London Affordable Rent and 13 intermediate shared ownership accommodation which is fully supported.
- The proposal would provide a flexible commercial unit and good quality residential accommodation. The impacts to neighbours would be limited and the proposal would encourage sustainable modes of transport other than the car, incorporate safe and secure bicycle access and servicing arrangements, incorporate environmental impacts and sustainability requirements to comply with Council policies subject to planning conditions and S.106 obligations.

6 CONSULTATION RESPONSE

- 6.1 The views of the Planning Service are expressed in the MATERIAL PLANNING CONSIDERATIONS section below.
- 6.2 The following were consulted regarding the application:

Mayor of London (GLA) (Statutory Consultee)

- 6.3 The GLA (referred due to the proposal being more that 30m high) made the following comments.
 - **Principle of development**: The principle of the comprehensive redevelopment of the site with a mixed-use development that retains employment floor space on-site and provides new residential units is acceptable.
 - **Housing:** The introduction of housing on the site will contribute to the council's housing targets. Additionally the scheme proposes 50% affordable housing which meets with the Fast-Track threshold of 50%, is former industrial land. In

terms of tenure, the mix of 62% LAR and 38% Shared Ownership accords with London Plan policy and is considered acceptable.

• **Urban Design:** The overall layout, massing and public realm improvements of the scheme raise no strategic concerns, however with regards to height, the council should confirm that they consider the site suitable for a tall building. In terms of residential amenity, the unit layout, orientation and access to facilities, private and communal amenity space is considered acceptable. In terms of architecture and design, the scheme is considered appropriate for its location and key architectural details should be secured to ensure the development is of the highest quality. The proposed development would not cause harm to the heritage significance of any heritage assets. Additional information on Fire Safety is also required.

(OFFICER COMMENT: justification for the tall building are covered in the officer report below, suitable conditions are proposed in relation to architectural details and additional fire safety information has been provided).

- **Transport:** A car free development is supported, however additional cycle storage is required in order to satisfy the requirements of Policy T5 of the London Plan 2021. A Delivery and Service Plan (DSP) along with a Construction Logistics Plan (CLP) should also be secured by condition. (OFFICER COMMENT: an increase in cycle parking in line with London Plan policy has been proposed and suitable conditions are proposed in respect to DSP and CLP)
- **Sustainability**: Further information on urban greening is required. (OFFICER COMMENT: this has been provided and is covered in the officer report below)

Transport for London (TFL) (Statutory Consultee)

- 6.4 In general, TFL have not objected to the proposal which supports Healthy Streets Indicators in terms of promoting sustainable transport, reducing car dominance, contributing towards clean air and creating a place to stop and rest. TFL welcomed that 95% of the proposed trip generation associated with the development will be from active and sustainable modes. TFL have raised the following:-
 - The development is proposed to be car-free with the exception of either 4 Blue Badge (BB) spaces or 3 BB spaces and 1 car club space be blue badge and the applicant should monitor demand for BB parking in a Car Parking Design and Management Plan; welcomes the EVC point but remaining spaces must make provision for passive EVC points in line with the new London Plan policy T6. 20% active and 80% passive EVC points should be provided for all BB parking spaces (OFFICER COMMENT: 3 spaces to be blue badge with EVC details and Car Parking Management Plan to be secured by condition).
 - Residents will be exempt from applying for car parking permits in any existing or future CPZ which should be secured through an appropriate legal mechanism (OFFICER COMMENT: this is recommended).

- A total of 99 long-stay and 2 short-stay cycle parking spaces falls short of the minimum London Plan standards requires 110 long-stay and 3 short-stay cycle parking spaces. The commercial cycle parking provision accords with the new London Plan, providing 5 long-stay and 2-short stay spaces. A minimum of 5% of the proposed cycle parking spaces should be accessible for larger and/or adapted cycles. Cycle parking should be increased to accord with the new London Plan Details secured by condition (OFFICER COMMENT: The applicants have increased the level of cycle parking in accordance with London Plan standards details t be secured by condition).
- Car Parking Management Plan, Travel Plan, Construction Logistics Plan and Delivery and Servicing Plan should be secured by condition (OFFICER COMMENT: conditions and head of terms are recommended).

Local Lead Flood Authority (LLFA) (Statutory Consultee)

6.5 The submitted strategy and overall approach meet most of the LLFA requirements, however, some clarifications and additional information is required. LLFA Recommendation: details acceptable subject to condition (OFFICER COMMENT: A condition is recommended).

Thames Water

6.6 No objection to the proposal. Conditions and informative in respect of piling, minimise groundwater discharges, surface water discharge, protect public sewers, water network and water treatment infrastructure capacity recommended (OFFICER COMMENT: recommendation includes conditions and informatives).

Designing Out Crime Officer

6.7 No objection subject to Secured by Design condition requiring details of security measures and confirmation certification has been achieved prior to occupation condition (OFFICER COMMENT: condition is recommended).

Land Contamination Assessment

6.8 Consider the submitted report to be satisfactory. Given the sensitivity of the proposed development and the findings of the submitted report, recommend standard condition is attached (OFFICER COMMENT: condition is recommended).

London Fire Brigade (LFB)

6.9 The location of hydrant must demonstrate compliance with the functional requirements of the Building Regulations (LFB GN29); CFD modelling to be submitted to LFB to justify design to ensure tenable conditions during the escape and fire-fighting stage and to ensure the staircase remains smoke free; details required to justify single stair condition to basement; the provision of a cut-off switch for photovoltaic panels on the roof; details of fire doors,

emergency lighting & emergency signage; wayfinding signage, the cause and effect of the sprinkler system; sprinkler cut-off switches and the duration plate, balconies fire resistance; the Premises Information Box and Regulation 38 pack (OFFICER COMMENT: condition is recommended).

7 LOCAL REPRESENTATION

7.1 The application has been publicised by way of neighbour consultation letters and site and local press notice as a departure. The number of representations received from neighbours, local groups etc. in response to initial consultation notification and publicity of the application were as follows:

No of individual response:19 Objections: 19 Comments:0

Including Objection Petition signed by 19 Residents of Bensham Lane and Kelling Gardens.

7.2 The following issues were raised in representations. Those that are material to the determination of the application, are addressed in substance in the MATERIAL PLANNING CONSIDERATIONS section of this report:

Summary of objections	Response
Overdevelopment	
The building will help create what a modern day slum.	Refer to paragraphs 9.2-9.5
Less than 50m away flats have just been completed	of this report.
and are still empty; area overpopulated.	
Design and Appearance	
Not in line with the character of the area. Far too high; the design and materials clash with the style and character of the neighbourhood; result in an eyesore; different from the existing residential architecture; height and scale impact on urban character. The proposal would tower over the houses in Elmwood Road, Bensham Lane, Broad Green Avenue and other roads.	Refer to paragraphs 9.13 – 9.42 of this report.
Amenity: noise, light, outlook, privacy, security	
Impact of noise/vibrations/ dust; invasion of privacy; undue noise from the building at all hours, especially balconies; existing business closes at 5pm.	Refer to paragraphs 9.54 – 9.73 of this report.
Affect the sunlight in neighbours garden and houses IN Elmwood Road no.11, 13, 15. Details of sunlight and daylight report incorrect in describing neighbours houses. loss of light to properties in Bensham Lane nos. 3 and 9; the sheer size will mean most housing in the area will lose natural sunlight for up to 70% impact on well-being of children	

Visual Impact Assessment misleading. The viewpoints in this assessment carefully chosen to represent the visual impact as minimal, which is far from the case for properties 11.13.15 Elmwood Road. Result in a concrete skyline, darkness and misery.	
Neighbouring properties will be directly overlooked 24/7 by windows, also balconies and terraces; lead to loss of privacy life-changing effect on neighbours; and the way they live in their houses and gardens; proposal little more than 3 feet distant from the back of neighbours garden; dominant and overpowering; In contrast Dartmouth House does not overlook.	
Neighbours worried about the security risk posed by the development; the proposed alleyway is likely to attract those involved in antisocial behaviour; present warehouse building effectively forms part of the boundary with no windows and no overlooking or loss of privacy.	
Accommodation Flats are very small; importance of space in living areas and the mental and physical health of occupants. None of the flats have disabled living spaces. Are these shared ownership/sheltered accommodation or for the private rental market? Currently a lot of empty blocks in the East Croydon area, People need (actually) affordable homes; lack of green space; promoting this as 'ownership' is miss-selling.	Refer to paragraphs 9.43 – 9.53 of this report.
Trees The proposal would reduce trees in area; the development should be appropriately screened.	Refer to paragraphs 9.35 – 9.36 of this report.
Transport 60 flats 2 cars each 120 spaces –parking is already a problem; traffic would increase and there are no spaces, within reasonable walking distance. Occupiers should not be able to apply for permit parking; an area heavily used by ambulances. This new block of flats will not guarantee its residents will not have cars despite the development stating this is a car free site. <i>Wind/Fire</i>	Refer to paragraphs 9.88 – 9.96 of this report.
Wind / airflow analysis and its impact on neighbouring areas is missing; Fire strategy details required.	Refer to paragraphs 9.74 and 9.76 of this report.
Sustainability Carbon impact; Installation of solar panels; Insulation measures should be included. Construction	Refer to paragraphs 9.83 – 9.87 of this report
Over excessive HGV traffic delivering building materials to construction site will block street; construction, deep drilling might affect structural	Refer to paragraphs 9.72 and 9.73 of this report

integrity of internal walls of houses; Noise from construction. Neighbours suggest applicants fund survey of their properties before work commences.	
Other	
Properties in Constances Road and 13 Elmwood has rights of way from Bensham Lane and rights of parking to the rear of our property (Deed of Grant). These rights must be preserved. Example of greedy developers who think only about profit;	neighbouring individual matters; remaining

8 RELEVANT PLANNING POLICIES AND GUIDANCE

- 8.1 In determining any planning application, the Council is required to have regard to the provisions of its Development Plan so far as is material to the application and to any other material considerations and the determination shall be made in accordance with the plan unless material considerations indicate otherwise. The Council's adopted Development Plan consists of the Consolidated London Plan 2015, the Croydon Local Plan (2018)
- 8.2 Government Guidance is contained in the National Planning Policy Framework (NPPF) amended in July 2021. The NPPF sets out a presumption in favour of sustainable development, requiring that development which accords with an up-to-date local plan should be approved without delay. The NPPF identifies a number of key issues for the delivery of sustainable development, those most relevant to this case are:
 - Achieving sustainable development (Chap 2)
 - Delivering a sufficient supply of homes (Chap 5)
 - Promoting sustainable transport (Chap 9)
 - Making effective use of land (Chap 11)
 - Achieving well designed places (Chap 12)
 - Meeting the challenge of climate change, flooding and coastal change (Chap14).
 - Conserving and enhancing naturel environment (Chap 15)
- 8.3 The main Planning Policies relevant in the assessment of this application are London Plan (adopted 2021) and Croydon Local Plan (adopted 2018). A list of the policies together with the relevant Supplementary planning Guidance are attached as Appendix 2.

9 MATERIAL PLANNING CONSIDERATIONS

- 9.1 The main planning issues raised by the application that the committee must consider are:
 - 1. Principle of development
 - 2. Affordable housing
 - 3. Housing mix

- 4. Townscape and visual impact
- 5. Housing and commercial quality for future occupiers
- 6. Impact on neighbours amenity
- 7. Impact on surrounding environment
- 8. Transport, parking and highways
- 9. Other planning issues

Principle of Development

- 9.2 In considering this proposal the local planning authority has had regard to delivering a wide choice of homes and supporting economic growth in favour of sustainable development in line with the principles of the NPPF (2021). Paragraph 69 of the NPPF acknowledges the contribution of small and medium size sites can make in meeting the housing requirements and supports the development of windfall sites. Paragraph 88 of the NPPF acknowledges that when considering edge of centre proposals local authorities should demonstrate flexibility on issues such as format and scale so that opportunities to utilise suitable edge of centre sites are fully explored.
- 9.3 Policy GG2 of the London Plan 2021 (LP 2021) identifies that to create successful sustainable mixed-use places that make the best use of land those involved in planning and development must: enable the development on sites within and on the edge of town centres as well as utilising small sites. In addition to this, proactively explore the potential to intensify the use of land to support additional homes and work particularly in locations that are well-connected to jobs, services, infrastructure and amenities by public transport, walking and cycling; applying a design–led approach to determine the optimum development capacity of sites. Policies H1 and H2 seek to increase housing supply and utilise small sites. While policy GG4 of the LP 2021 acknowledges that development should ensure that more homes are delivered, with strategic target of 50% genuinely affordable, crate mixed and inclusive communities, good quality homes with high standard of design.
- 9.4 At a local level, Policy SP2.1 of the Croydon Local Plan (2018) (CLP 2018) sets out that the Council will apply a presumption in favour of new homes. Policy SP2.2 commits to the delivery of 10,060 homes across the borough's windfall sites ensuring that land is used efficiently and that developments address the need for different types of homes in the borough while Policy DM1 enable housing choice for sustainable communities through the minimum provision of family homes. Policy SP3.1 of the CLP 2018 encourages innovation and investment into the borough to support enterprise and increased employment The Council has adopted a '4 Tier Approach' to the retention redevelopment of land and premises relating to industrial/employment. Policy SP3.2 of the CLP 2018 identifies this approach while policy DM8 ensures that developments in edge of centre locations maintain the vitality and viability of the boroughs town centres.
- 9.5 Officers consider that this proposal has had regard to delivering a wide choice of homes in a sustainable form of development in line with the principles of the NPPF, the London Plan and the Croydon Local Plan. The proposal is acceptable in principle, maintaining and improving employment activity to this site in line with

DM8 (as further explained below) while providing a choice of housing for all people at all stages of life in line with policy DM1, overall making best use of this site.

Existing and proposed uses

- 9.6 The existing building occupies 1,059sqm of floorspace and is identified as failing within Tier 4 employment use (on a Scale of 1-4). Much of the building is in a poor condition with large areas unused and not marketable under current standards as described by the applicants own marketing assessment. The building currently provides a low level of employment with only 4 employees. The proposal would introduce a flexible, modern, marketable commercial unit, albeit with a reduced floorspace of 347sqm but with the capacity to increase employment by 70% (12 employees, based on floorspace).
- 9.7 Since the Committee meeting in December 2020, the applicants have clarified that the proposed commercial uses would fall within Use Class E Commercial Business and Service (g) ii (research and development of products and processes) and iii (industrial process), F1 (learning and non-residential institutions) excluding place of worship and F2 (local community uses). These proposed uses would accord with the permitted uses identified in Table 5.1 and therefore accords with policy SP3.2. The inclusion of a mixed scheme involving a significantly improved and adaptable commercial premises, increase employment, improve viability and vitality to the area in line with National and London Plan requirements; involving uses allowed within the CLP 2018 and is acceptable in principle. The existing building holds no architectural merit and is neither locally nor statutorily listed. Therefore, there is no objection to its demolition.
- 9.8 This is a small site within a mixed setting at the edge of district centre with predominantly residential accommodation to the north. The proposal would make a suitable contribution to the boroughs housing stock in a sustainable location. The proposal would be in line with the NPPF, London Plan and the Council overall strategic policies SP2, SP3 and DM1 in terms of the contribution of small and medium size sites, making the most through intensified development, to provide a choice of homes, in a well-connected location, while improving the environment and immediate surroundings. The principle of the proposed uses are therefore acceptable.

Affordable Housing

9.9 Policy SP2.4 of the CLP 2018 states that on sites of ten or more dwellings the Council will negotiate to achieve up to 50% affordable housing (subject to viability), and seek a 60:40 split between affordable rented homes and intermediate (including starter) homes; unless there is agreement between Croydon Council and a Registered Provider that a different tenure split is justified and subject to national regulations on provision of starter homes. In line with Policy SP2.4 and the London Plan threshold approach to applications (Policy H5), the proposal includes 50% affordable housing by habitable room (31 of 60 flats, so 52% by unit). From the offset the applicant has presented a scheme compliant with London Plan Policy H4 including engaging with an affordable

housing provider. The Mayor has acknowledged this by confirming the scheme is eligible for Fast Track Route (without the need for a viability appraisal).

9.10 In terms of tenure, the mix of 58% of the flats to be London Affordable Rent (62% by habitable room) and 41% to be Shared Ownership (38% by habitable room) accords with SP2.4 of CLP 2018 and London Plan policy and is therefore considered acceptable. The Council's affordable housing officer has confirmed discussions are ongoing between the applicants and a Registered Provider (RP) in delivery of the affordable housing. Since the presentation to Committee in December 2020 these discussions have further evolved, with the RP identifying an interest in delivering the entire 60 unit site. However, this recommendation seeks to secure 50% affordable housing provision through the legal agreement). Considering the level of affordable housing provision, Mayoral support for the housing provision, RP interest in site delivery and Council policy compliance, officers support the proposed affordable level which significantly weighs in favour of the scheme and the overall public benefit associated with the proposal.

Housing Mix

- 9.11 Policy SP2.7 of the CLP 2018 identifies that the Council will seek to ensure that a choice of homes is available in the Borough that will address the Borough's need for homes of different sizes for both market and affordable housing. Policy DM1 requires appropriate housing choice for sustainable communities and within urban areas of high public transport accessibility and states that in this location with PTAL 5 at least 40% of units should have three or more bedrooms. The only exception to this would be where there is agreement with the associated affordable housing provider that three or more bedroom dwellings are neither viable nor needed as part of the affordable housing element of any proposal.
- 9.12 The proposal would provide 41% family sized housing for the private housing (12 of the 29 flats) in line with this requirement. In terms of the affordable accommodation only 6% (2 of 31 flats) would be 3 bedroom family sized flats. However, the RP has confirmed this position in terms of the viability of the project. Based on the confirmation officers are satisfied that the proposal would provide the appropriate mix in line with Council policy adding to the Council overall strategic target of 30% of all homes by 2036 to have three bedrooms or more and engaging DM1.1(a) by having an RP on board.

Townscape and visual impact

Tall Building Policy

9.13 SP4.5 of CLP 2018 sets out that tall buildings will be encouraged in the Croydon Opportunity Area, areas in District Centres, locations in areas well connected to public transport interchanges and where there are direct physical connections to one of the above. Policy SP4.6 is also of note and applications for tall buildings will be required to: respect and enhance local character/heritage assets, minimise environmental impacts, respond sensitively to topography, make a positive contribution to the skyline and image of Croydon and include high quality public realm in their proposal.

- 9.14 When considered in relation to this proposal, the relevant parts of Policy DM15 of CLP 2018 identifies that tall or large buildings must respect and enhance local character proposals; will be permitted where they are located in place specific areas as outlined by policies DM34 to DM49; they should be located in areas with a minimum Public Transport Accessibility Level (PTAL) rating of 4; be of exceptional design quality; that the building height, footprint and design relates positively to nearby heritage assets and improve the quality and access to open space; should include at least an active ground floor and inclusive public realm.
- 9.15 Policy D9 of the London Plan 2021 expands further when considering tall buildings and states that development proposals should address the views of the building from different distances; reinforce the spatial hierarchy of the local and wider context, aid legibility and wayfinding; ensure architectural quality and materials should be of an exemplary standard maintained throughout its lifespan, and avoid harm to heritage assets and their settings. This is also considered into terms of the functionality of the building, its environmental impacts and its overall cumulative effect which is expanded further on the report.
- 9.16 The relevant place specific policy of the CLP 2018 is DM36 which details that within Broad Green Local Centre proposals should ensure that they positively enhance and strengthen the character of Broad Green Local Centre, and facilitate growth, development and complement the existing predominant building height of 2 to 4 storeys. It is relevant to note the close proximity of the site to London Road and that the CLP identifies the general character of London Road as consisting of 'large buildings with continuous frontage line' and 'large buildings with spacing'.



Image 3: Showing line of taller buildings on the left and smaller buildings on the right with the application site outlined in red on edge of District Centre

9.17 At 11 storeys in height the building would be located north of 9-storey Dartmouth House, opposite 3-8 storey Bedford House to the west, 90m from the 5 storey block Half Moon Court 301 London Road to the south; 200m from the 8 storey block The Interchange; and just over 200m from 14-storey residential block City House to the west. Therefore in view of its position on the edge of District Centre and proximity to similar other tall buildings, the development would be considered as reflecting predominant heights in terms of its immediate surroundings in accordance with policy while stepping down to reflect the lower level characteristic terrace properties further north.

9.18 As part of its overall assessment the proposal underwent a VU CITY analysis which demonstrated that the building would be noticeable from limited viewpoints. The site is not located within or nearby any Conservation Area. The proposal would not impact on any listed buildings, the nearest being Oshwal Grade II Listed Church Building located on London Road 288m away to the west of the site. Officers have considered therefore that there would be no harm to heritage assets as a result of the proposal.



Image 4 View of proposed building from along Bensham Lane looking south towards London Road

- 9.19 The block at 11 storeys is considered to be a departure from policy, when considering the place specific policy and the Tall Building policies of both CLP 2018 and the London Plan 2021. However, a Local Planning Authority may depart from development plan policy where material considerations indicate otherwise. It is important that the Croydon Local Plan is read as a whole, and that failure to comply with a single policy within the plan would not necessary lead to a sustainable reason for refusal.
- 9.20 In this case, the site meets many of the criteria's set out by both the strategic and detailed Tall Building policy. It is located in an area with good access to public transport (PTAL 5), as well as local shops and services within the District centre, it provides improved and increased employment while providing a good affordable residential affordable housing. An assessment of how the scheme achieves a high quality design, would make a positive contribution to the immediate surroundings and wider environment is examined below.

<u>Density</u>

9.21 The proposal would make full potential of the site, by maximising density. Policy D2 of the London Plan (2021) allows for proposals which exceed capacity, but are acceptable in terms of use, scale and massing, given the surrounding built

form, to be delivered in appropriate areas and should be positively considered where appropriate.

- 9.22 Policy D3 of the London Plan expands further identifying that all development must make the best use of land by following a design-led approach that optimises the most appropriate form and land use for the site. The design-led approach requires consideration of design options that responds to a site's context and capacity for growth. In delivery of good design Policy D4 requires that sufficient design analysis and development certainty is provided to help bring forward development and ensure high quality through the design-led approach.
- 9.23 The applicants have submitted a character appraisal study and townscape analysis, alongside demonstrating the impact of the building on the immediate surroundings using 3D modelling through VU city. The proposal was presented to the Place Review Panel (PRP) followed by a pre-application Planning Committee, to ensure the proposed height was justified through a high quality design and public realm that seeks to enhance the local character and streetscene. The density is supported.

Site layout and massing

- 9.24 The proposed building would be irregular in form with four main sides stepping up in height from 3 storeys to 11-storeys from the north east to south west, narrowing with the southern tip of the site facing towards London Road. The siting of the building footprint has been informed by the boundary lines of the site and responds to the immediate context by continuing the building line adjacent to the neighbouring development at the rear of 2 Bensham Lane stepping up from the lower residential properties to the east.
- 9.25 Officers are in support with the proposed distribution of height (with the highest element facing London Road). Whilst the proposed height is significantly taller than properties adjacent, particularly on Bensham Lane, on balance, the approach to the massing can be supported subject to a high quality design that positively mediates between urban edge of London Road and the suburban streetscene on Bensham Lane through high quality design and integrated public realm.



Image 5: Proposed ground floor layout plan

9.26 The building would align with the site boundary along the south and for a third of its length along Bensham Lane to form the tip, but would be set back from the remainder of the Bensham Lane frontage to form new public realm, landscaping and parking. The building adequately address the site constraints with the taller but slender form towards the south and wider more reduced form and lower residential buildings towards the north. The inclusion of the commerical/community use on the ground floor with the entrance facing London Road and the separate residential access facing Bensham Lane is supported. The provision of the communal garden with the off street parking on the northern edge utilising the existing access and the back of house entrances to the commercial/community uses creates distinct frontages which is supported from a design perspective. The proposal would positively respond to local distinctiveness in terms of its layout, orientation, scale, appearance and shape. The proposal would enhance the activity and appropriately frame the public realm complement the existing street scape and surrounding area at this point. Subject to high quality public realm, boundary treatment and landscaping which would be secured by condition the proposal would create a comfortable pedestrian environment along this section of Bensham Lane.

Architectural Design

9.27 The proposed scheme is defined as a tall building in its context and therefore must address specific tall building design requirements. London Plan and Local Plan guidance identifies the importance of a distinct top, middle and base on tall buildings to reduce the overall impact of the proposed massing and ensure the street scene elevation relates to the pedestrian scale. This has been incorporated as part of the façade approach, via an articulated grid that distinguishes the ground floor level commercial/community use and residential access. A weighted top of the building is also proposed, which provides a defined and attractive edge to the building when viewed from afar.




Image 6: Proposed architectural grid approach of the building with commercial/community ground floor and residential on upper floors.

- 9.28 The applicant has undertaken character analysis looking into the expression, materiality, fenestration and detailing of the local context at a range of scales. This has included specific analysis of the local colour tonality which has informed the façade colour palette. Officers support the proposed use of brick and metal panelling in the building appearance. In line with previous Members comments officers suggested a warmer colour palate to bridge the suburban Bensham Lane and urban conditions of the London Road end. The applicants have proposed changes in mortar. Further examination of this approach would be secured by condition. Finer details in respect to window fenestration (reveal depths, materials, etc.), building façade treatment and finish to both the commercial and residential entrances, to ensure that they are clearly legible and positively enhanced, would be secured by condition.
- 9.29 To ensure the design quality presented is brought through to completion of the development, officers recommend this is safeguarded in line with Policy D4 f(4) of the London Plan through the 106 agreement by ensuring the ongoing involvement of the original design team to monitor the design quality through to completion.

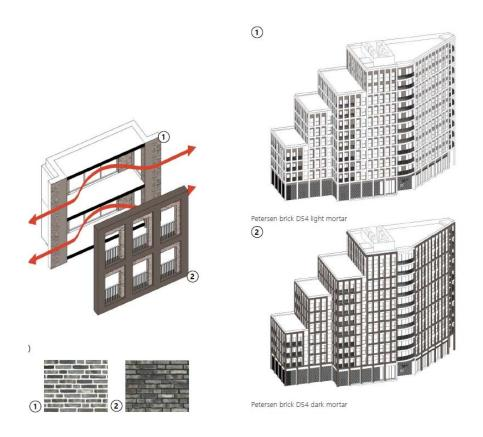


Image 7: Image demonstrating concept of warmer mortar treatment (1) when compared with darker mortar treatment (2) to the building



Image 8: Proposed CGI of building displaying warmer tonality

9.30 The Council acknowledges the important role that public art can play in enhancing the setting of a building and creating a visually stimulating public realm strengthening local distinctiveness. Policy DM14 of the CLP (2018) states that all major schemes are to include public art which responds to the local character. Public art should make a positive contribution to the public realm; and provide the opportunity to engage with the local community in its creation. The applicants have agreed to the inclusion of a form of public art on site. To ensure that a high quality public art commission is successfully delivered, a detailed brief outlining budget, design development, visualisations, production, installation should be developed. Officers suggested that the applicant consider the ground floor blank walls as a potential location for the public art, and/or the ground floor boundary treatment. The details of the brief to be secured by S106 agreement.

Public Realm, landscaping, neighbouring trees

9.31 There are no trees situated within the site boundary. Through setting the building back along the Bensham Lane frontage, the proposal would introduce a green pocket multi-functional area by providing external amenity space, play space, and a communal area. The proposal would enhance the public realm at this point with a new tree line approach to help soften the appearance by creating a hedged boundary line, with a rationalised parking layout which enables the ground floor play areas to link more effectivity identifying clear paths to back of house areas.



Image 9: Image showing proposed public footpath upgrade and ground floor landscaping plan

- 9.32 The landscaping plan has been modified to reflect changes to the public realm in securing a treeline approach within the boundary of the site and along the public footpath. The proposed tree planting is welcomed. Details of species of trees would be required, and an analysis would have to be undertaken in terms of highway safety and to ensure that there are no underground services requirements to restrict new tree planting. Details would need to be provided of the type and future on-going maintenance of all planting on site and along the footpath.
- 9.33 The applicants have proposed a robust planting scheme to the communal amenity areas requiring less maintenance while also providing habitat for insects and birds. Details of boundary treatment, hedging, lighting and seating would be secured by condition. The proposed roof top amenity is supported. A water system has been outlined to guarantee a healthy life to the planting especially on the terraces. This would involve minimum maintenance with water taps provided on all terraces to allow for manual irrigation; details to be secured by condition. Officers advise that landscaping proposed is acceptable.
- 9.34 Members previously expressed concern over the external triangular area towards the northeast of the site. This area has direct access from the commercial/community premises and would be used as a dedicated external space for the operator, the maintenance of this being the responsibility of the operator. The applicant proposes introducing trees in this area. The residential elements will not have use of this area and will therefore not be required to contribute towards its upkeep. The applicants have advised that as part of any future lease, the landlord will retain step in rights to maintain this area, if the tenant fails to do so, the cost of maintenance would be charged back to the tenant.

- 9.35 The applicants tree report has identified pruning of neighbouring Cypress tree (T7) in rear of no.11 Elmwwod Road who's limbs have grown over on to the site and which appears to have been pruned in the past. Two further mature Common Lime trees (T6 and T8) has also been identified to the rear of no.11 between 5m and 8m from the site. The report identifies that the canopy spread of branches for both trees T6 and T8 is sufficiently remote from the proposals to be unaffected by construction works. Five ornamental apple trees have been identified in the rear of Dartmouth House to the south east. The report identifies that these would be unaffected and effectively protected during construction. Tree Officers have reviewed the report and do not raise any objections. Subject to details requiring tree protection measures prior to commencement it is considered that there will be a neutral impact upon these neighbouring trees.
- 9.36 The proposal is subject to London Plan 2021 Policies G1 (Green Infrastructure) and Policy G5 (Urban Greening). In accordance with these policies and as part of its overall calculation the applicant has included semi-natural vegetation, green roof areas, perennial planting and trees in tree pits to demonstrate how the scheme meets the Urban Greening Factor (UGF) target. The proposal has been amended to include additional greening with provision of new trees to the north and west of the site and at 0.60 would exceed the 0.4 required by policy for a residential development. Officers are satisfied that a condition would ensure that the additional requirements would be introduced to the meet the full requirement.

Designing Out Crime

9.37 The proposal was considered by the Metropolitan Police Service's Designing Out Crime Officer who advised that the site should be well thought out to minimise the risk of criminal activity. They have not raised any objection subject to the applicants achieving Secured by Design accreditation through a planning condition.

Conclusions on townscape and visual impact

- 9.38 The scheme constitutes a tall building outside an area designated for tall buildings, and as such is a Departure from the development plan. However VU city analysis has demonstrated the minimal impact the proposal would have from a number of varied viewpoints and would not impact on any heritage assets (both designated and undesignated). As set out above, these issues require careful consideration as to whether the proposal is acceptable. The scheme is not in an area identified for tall buildings, but all the other criteria set out in policy DM15 are met (such as the high PTAL of the site, quality of the scheme etc).
- 9.39 Townscape analysis provided as part of the Design & Access statement presents the scheme within its broader context of London Road and its surrounds, which includes the variety of heights and building typologies. The proposed massing responds to this condition in its design, with the highest point of the massing facing towards London Road which is an appropriate approach. Efforts to mediate any visual impact of the scheme have been incorporated through its stepped massing approach, introducing a finer grain to the massing overall that reflects the suburban context of Bensham Lane

- 9.40 In terms of the Departure the policy departed from is the requirement in DM15 for tall buildings to be located in areas identified (policy DM15a), which is consistent with D9 of the London Plan, and the Broad Green place specific policy for buildings to be up to 4 storeys in height complementing the character of the area. A Departure must be justified by material considerations that outweigh the departure.
- 9.41 Officers consider that there are material considerations outweigh the departure as follows:
 - scheme's contribution to sustainable development through its use of a well located accessible site,
 - high quality of design and landscaping proposed throughout the site
 - benefits through the provision of improved public realm;
 - the good provision of residential units and affordable housing units;
 - new and fit for purpose employment provision.
- 9.42 Therefore, officers are satisfied that a Departure is justified in accordance with the requirements of the Development Management Procedure Order 2015.

Housing and commercial quality for future occupiers

- 9.43 Policy SP2.8 of the Croydon Local Plan 2018 indicates that housing should cater for residents' changing needs over their lifetime and contribute to creating sustainable communities. Individual units should meet the standards set out in the London Housing SPG and Nationally Described Space Standards. This is also covered in D6 of the London Plan 2021.
- 9.44 The proposed building would have legible and well-designed entrances for both the residential and commercial uses. The recessed residential entrance area would have direct sightline along Bensham Lane facing towards London Road. Within this area would be post boxes in line with secured by design requirements. Internally, the residential communal spaces at ground floor level would have a generous entrance width, sensible layout, with two lifts in a central core, access to bin, bulky waste and bike storage. Travelling up through the block, the space and access would be replicated with 12.5 metres the longest distance for only 3 flats of the 60 to access the lift. A maximum of seven flats would exist per floors on levels 1-3, reducing to six and finally four. There would be easy access for residents to use the communal amenity areas at levels 4, 7 and 9.

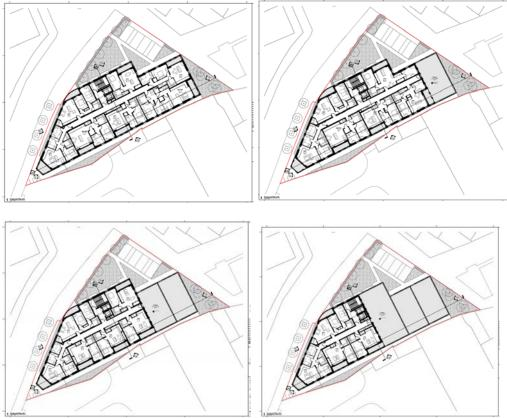


Image 10: Typical internal floor layout with size of flats and access to communal amenity areas at various levels.

9.45 All units would comply with the Nationally Described Space Standards, with sensible layouts, storage space and well-proportioned rooms. 41 of the flats would be dual aspect with 19 single aspect south facing units, which would mostly be one-bedroom flats all of which would be no deeper than they are wide thereby allowing good access to natural light. No north facing single aspect units are proposed. The applicants light assessor states that "the proposed habitable rooms within the scheme will benefit from good sky visibility owing to the orientation of the proposed building and positions of the windows. The proposed living/kitchen/dining rooms have been designed with the living area closest to the windows to maximise daylight amenity in this area of the rooms, the majority of living/kitchen/dining rooms are also multi-aspect which will increase daylight availability. The windows orientated in a southerly direction will benefit from good levels of sunlight amenity, particularly in the mornings when the sun path is largely unobstructed. Overall the proposed habitable rooms are expected to receive adequate levels of daylight and sunlight amenity that are contextually appropriate for the area and commensurate with other developments of a similar scale in the borough." Officers are satisfied that the proposed rooms would receive reasonable levels of light with single aspect flats restricted to the south in line with design solution for this site. The flats would receive good ventilation, daylight, sunlight, outlook and privacy with windows at least 16m from nearest windows directly opposite to the west. The applicants have provided a thermal study report as required by Policy D6 (c) of London Plan (2021) which demonstrates that each flat would benefit from a mechanical ventilation heat recovery system, ensuring the building design reduces any risk of overheating.

Blinds are also proposed within the building as part of the strategy mitigating any potential overheating.

- 9.46 The site lies close to London Road and this is an obvious source of noise pollution. To ensure that a reasonable level of amenity for future residents is obtained throughout the year, the proposal would have to be in accordance with the findings of the supporting noise report and noise mitigation measures (double glazing and ventilation systems) will be secured by way of condition.
- 9.47 The applicants have submitted a fire statement identifying aspects such as fire competency, construction method, products and materials to be used, means of escape and evacuation strategy, and passive and active fire safety measures.. This has been bolstered following GLA comments. Officers have reviewed the information alongside our Building Control colleagues and consider the report generally acceptable. Officers acknowledge that it is unreasonable at this stage for detailed management strategies to be in place as this matter will be finalised through the Building Regulations regime. Subject to a condition to include details of fire service vehicle arrangements, risk free waiting facilities at lift location and further information on an operations management plan and the sprinkler system updated to reflect current requirements; the proposal is considered acceptable and would form part of the Stage 2 submission to the GLA to meet D12 of the London Plan 2021. Following consultation with the London Fire Brigade further details would also need to demonstrate the location of fire hydrants, smoke free corridors, emergency measures, cut-off switches, fire doors, lighting sprinkler system and signage. All aspects are covered by a suitably worded condition.

Accessible Housing

9.48 Level access is proposed throughout the building. 6 (or 10%) of the proposed units are designed to be accessible 'wheelchair user' dwellings, which satisfies the Local Plan requirement for new homes to comply with Building Regulation Part M4(3) (Wheelchair User Dwellings). The remaining 90% of units would be accessible and adaptable M4(2) dwellings. Planning conditions are recommended to secure compliance with Parts M4(2) and M4(3) of the Building Regulations. The site offers level access routes to wheelchair accessible parking with each of the 4 spaces blue badge permit holders.

Outdoor Amenity Space and Playspace

- 9.49 In line with the London Plan Housing SPG standards each of the units would have their own private amenity space by way of balconies and access to communal amenity space areas. The private balconies range from 5 to 8sqm and the building also includes communal amenity space and child playspace spread over four levels (as detailed within the public realm and landscaping section). This allows opportunity for residents to access areas of open space with direct sunlight throughout the day.
- 9.50 In terms of play space, the child yield calculator expects 27 children to reside in the development, with the development required to provide 261 sqm of play space. The proposal includes 419sqm of play space across the site. The combined shared landscape amenity areas and the private amenity spaces (balconies) would meet with the minimum benchmarks for the play space requirements for 0-17 year olds on-site which is fully supported.

Agent of change

9.51 In line with London Plan Policy D13, the upper residential floors have been designed to factor in the proposed ground floor uses in respect to noise and other nuisance generating uses; the full details to be secured through conditions with the development to be completed in line with applicants acoustic survey. The ground floor level has be designed with regard to existing neighbouring occupiers. Details of flues, extracts, sound measures would safeguard neighbouring amenity and ensure that the responsibility for mitigating any potential future noise and nuisance lies firmly on the new development. Further restrictions in terms of hours of operation, service, delivery and service plans and preventing the introduction of alternative noise generating uses would further safeguard neighbouring amenity.

Housing Quality Summary

9.52 Overall, the proposed development would provide well-designed homes which would offer a sense of arrival and place of retreat, in line with CLP 2018 and the London Plan, as well as the aspirations of the London Housing SPG. The homes themselves would offer residents a combination of good outlook, privacy, sunlight and daylight, internal spaces and private amenity spaces. There would also be also be well-designed communal landscaped gardens and playspace. Overall, the proposal would all offer an acceptable standard of accommodation.

Commercial/community quality

9.53 In terms of the commercial/community floorspace, the design offers high floor to ceiling heights, which allows for mechanical ventilation systems to be fitted in the ceiling void, good sound insulation and accommodating measures for vibration transfer mitigation. The commercial/community frontage would have generous windows with integrated louvres and has been designed with flexibility in mind so that it can accommodate all permitted uses and be attractive to the widest possible commercial market or appropriate community uses. Other requirements, such as back of house facilities, dedicated bike and waste store, toilets and kitchenette have also been incorporated. Details of ventilation systems would need to be secured by condition.

Impact on neighbouring amenity

- 9.54 Policy DM10.6 states that the Council will not support development proposals which would have adverse effects on the amenities of adjoining or nearby properties, or have an unacceptable impact on the surrounding area. Neighbours have objected to the proposal in reference to loss of natural light, overlooking and privacy, outlook, noise and disturbance and security issues.
- 9.55 The proposed site has residential development surrounding on all sides with distances varying from 8.1m to the proposed development to the north (currently under construction) to 41.2m to the rear of cottages in Dartmouth House. (As shown in diagram below)

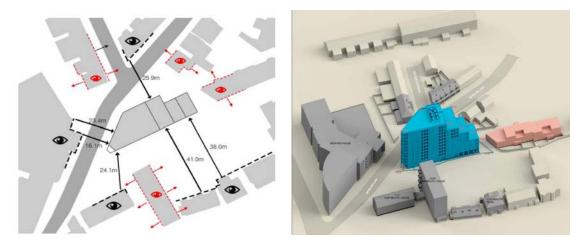


Image 11 Separation distances between the development and neighbouring buildings indicated on plan and 3D depiction.

Light issues

- 9.56 The applicants sunlight/daylight report (SDR) has been based on BRE Report 'Site Layout Planning for Daylight and Sunlight: A guide to good practice Second Edition' (2011).
- 9.57 The GLA's Housing Supplementary Planning Guidance (published March 2016) states the following with regard to daylight and sunlight amenity at paragraphs

"BRE guidelines on assessing daylight and sunlight should be applied sensitively to higher density development in London, particularly in central and urban settings, recognising the London Plan's strategic approach to optimise housing output (Policy 3.4) and the need to accommodate additional housing supply in locations with good accessibility suitable for higher density development (Policy 3.3). Quantitative standards on daylight and sunlight should not be applied rigidly, without carefully considering the location and context and standards experienced in broadly comparable housing typologies in London" (see Appendix 3 for definitions)

- 9.58 The proposed building would be 26m from terrace houses Nos.5 11 Bensham Lane located opposite to the north. The applicants SDR identifies these windows to be habitable rooms. The windows to properties 7-11 using the Vertical Sky Component (VSC) would retain 0.80 times its existing daylight value and would meet BRE test. The SDR identifies that existing daylight light levels to no.5 would be slightly below this 0.70 to 0.78 however the daylight/distribution (DD) to these rooms would be in line with BRE requirements with negligible changes in the lit area of these rooms. In terms of sunlight the results show each of the properties would continue to receive acceptable level of annual probable sunlight hours (APSH) including during the winter in line with BRE standards. The report has also considered overshadowing of these neighbours gardens and found that each would retain at least 2 hours of direct sunlight to at least 0.80 times the area in line with BRE guidance.
- 9.59 The proposed building would be 25m from nos.1 and 2 Kelling Gardens with no.1 opposite on the corner of the junction with Bensham Lane. 10 of the 11 windows in no.1 would comply with BRE Guidance with acceptable level of VSC and D/D

levels. The exception being a single window in the ground floor side elevation facing Bensham Lane which would have a reduction of 0.47% in VSC and reduced form 98% to 51% in DD. However this window faces south and in terms of sunlight would receive acceptable level of APSH including during the winter in line with BRE standards. All the windows in no.2 Kelling Gardens would comply with BRE guidelines using both VSC and DD with no windows facing south. The rear gardens of these properties would retain at least 2 hours of direct sunlight to at least 50% of each garden meeting BRE requirements.

- 9.60 The proposed building would be 16m-24mm from the 3-5 storey block of flats at Bedford House (max 8 storeys) located opposite to the west 26 of the 46 windows of Bedford House would comply with the guidelines using the VSC test retaining at least 0.80 times their existing VSC value. The 20 windows not meeting the guidelines would retain between 0.52 and 0.75 times the existing VSC value, so equating to some major adverse impact. The DD results show that of the 38 rooms tested, only 5 rooms would not achieve BRE guidance retaining between 0.71 and 0.77 marginally below the BRE Report recommendation of 0.80. A significant number of the flats have windows beneath projecting balconies which restrict daylight. Further testing demonstrates that the VSC levels without balconies but with proposed development would be higher than the existing conditions, ie: with the balcony but without development. This the applicants state demonstrates that the form of development of Bedford House impacts on the internal receipt of light. Officers accept this approach as it is allowed for in the BRE guidance. In terms of sunlight 30 of the 38 rooms would comply with the BRE for APSH and 36 rooms would comply with the guidelines for sunlight in the winter months. A similar test without balconies show that all 38 rooms would comply with BRE guidance demonstrating further that the design of Bedford House accounts for impacts on light for these neighbouring occupiers. Given the flexibility to be applied when assessing daylight and sunlight, alongside the balcony testing, the impact on these adjoining occupiers is, on balance, acceptable.
- 9.61 The proposed building would be between 14m-42m north of the block of flats at Dartmouth House which comprises three sets of buildings, a three storey (flats 1-12) and nine storey block (flats 13-40) and a terrace of four bungalows (nos.41-44). The applicants SDR for flats 1-12 shows kitchen and bathrooms in the west elevation set back beneath a recessed covered walkway. 3 of the 8 windows would have acceptable level of VSC with the remaining windows experiencing only a small reduction (of 1.1% to 1.5%) in levels which are unlikely to be perceptible to occupiers with acceptable DD levels of at least 0.8% their former value. Given the site is to the north of Dartmouth House, there is no requirement for sunlight to be tested. Each of the flats 13-40 have windows to a duplex layout with the single windows facing north secondary windows to living room/kitchen and bedrooms. These windows would have acceptable levels of VSC with only minor reductions (retaining 0.77 to 0.78 times) to kitchen windows, however DD shows full compliance; with all windows located within 90-degrees due south receiving acceptable levels of both annual and winter sunlight. The proposal would result in a moderate adverse reduction (0.67-0.75) in VSC to the kitchen and bathroom windows of each of the bungalows below the BRE level 0.80, with each of these rooms receiving at least 58% DD. However the main

living areas and bedrooms would face south and therefore would be unaffected by the proposal ensuring acceptable level of accommodation for these occupiers.

- 9.62 The proposed building would be 34m from the rear of no.11 Elmwood Road located to the south east. The SDR shows that 6 of the 10 windows assessed would comply with VSC levels. 3 of the 4 windows not meeting levels would be marginal below requirements 0.76 0.78 (minor adverse) with the outstanding window receiving 0.63 (moderate adverse) level below BRE value of 0.80. In terms of DD 7 of the 8 rooms assessed would comply with the outstanding room receiving 0.77 times its former value (minor adverse), marginally below 0.8. The report makes the point that the dense garden of this neighbour would form additional obstruction of the development during summer months. This relationship is acceptable.
- 9.63 The site at Barnacle Works currently under construction lies 9m at its nearest point to the north of the application site. However none of the habitable windows of this development would face the application site and therefore the proposal would have limited impact in terms of daylight and sunlight. In terms of overshadowing the external areas of this site would retain at least 2 hours of direct sun on 21st March. Likewise on the 21st June the report states that amenity areas would retain high levels of sunlight in compliance with BRE guidance.
- 9.64 The proposed building would be 17m from nos.20 and 20a Bensham Lane located to the north east, with a first floor obscured glazed bathroom window and ground floor high level obscure glazed window in the flank elevation of no.20 facing the application site. Any light to these rooms would be impacted by the obscured glass and existing building on the site. Officers accept overshadowing analysis only as windows in side elevations are not fully protected in planning terms and guidance suggests a flexible approach. In terms of overshadowing the external areas of this site would retain at least 2 hours of direct sunlight to at least 0.8 times the area on March 21st and in excess of 90% of the area on June 21st.
- 9.65 The proposal would be 70m south of properties in Constance Road and therefore these houses were not included in the light survey. The proposal would not impact unduly on these neighbours amenity in relation to light impact.
- 9.66 Overall the report demonstrates that the majority of properties would not be adversely affected by the development. Given the flexibility to be applied when assessing daylight and sunlight, officers conclude that the development would have an acceptable impact on the daylight and sunlight amenity to the neighbouring residential properties.

Overlooking, privacy, outlook

9.67 The proposed building would be 26m from properties to the north (5-11 Bensham Lane and 1 Kelling Gardens) compliant with minimum window to window distances (18m) set out within the SPD in terms of privacy and outlook. The combination of the massing of the building at the furthest southern point of the site and its set back from Bensham Lane would limit any potential impact in terms of outlook and reduce any potential of overlooking and privacy for these neighbours.

- 9.68 The proposed building would be 16m 24m from the 3-5 storey element of Bedford House to the west. Due to the reasonable distances and position the proposal is unlikely to lead to serious loss of amenity for these neighbours in terms overlooking or privacy. The proposal would create a development to mirror that of Bedford House creating a similar outlook for occupiers and neighbours which is common across the Borough where sites lie directly opposite each other.
- 9.69 The proposal would maintain reasonable separation between 14m 42m from flats and houses in Dartmouth House to the south. Due to the building position and orientation with Dartmouth House the proposal would not result in undue overlooking to the secondary kitchen or bedroom windows of these flats with no direct loss of privacy for these neighbouring occupiers.
- 9.70 The proposal building would be between 34-42m from the houses in Elmwood Road nos. 11, 13, 15 to the south east. The proposed building would be compliant with minimum window to window distances in terms of privacy and outlook. The step up in form would limit the building impact in terms of overlooking on to the rear garden of no.11 with the first 6 floors of the building being nearest to this neighbours garden. An assessment of window openings along the boundary with no.11 identifies 9 windows to 3 flats at levels 1-3 (three secondary living room windows and six to bedrooms, in addition to balconies for each flat); 3 further secondary windows to 3 more flats at levels 4-6 in addition to balconies. The inclusion of obscured glazing 1.7m up from internal floor level to these windows and details of balcony screening to these 6 flats would safeguard neighbours amenity and reduce the potential for overlooking. Furthermore the applicants point out that the impact of an establish tree line to the rear garden of no.11 further would further reduce the impact of the development on neighbour amenity. To conclude, the rear 10m of these properties would be safeguarded, as required by policy DM10.6.
- 9.71 No windows would exist in the flank elevation of the proposed development currently in construction at the rear of 2 Bensham Lane to the north. The potential occupiers of this site are therefore unlikely to be directly impacted in terms of overlooking, privacy or outlook. The building would be 17m from the flank elevation and garden of 20 Bensham Lane. The building would step up away from this neighbour and is unlikely to significantly impact in terms of overlooking, outlook or loss of privacy.

<u>Noise</u>

- 9.72 The site is surrounded by a number of neighbours that could be affected by the development during demolition, construction or on completion. The applicants have submitted a Construction Logistics Plan (CLP). Environmental officers require further confirmation of the information submitted, the details of which would be updated to reflect amendments in the proposal and secured by precommencement condition. Rigorous construction environmental management plans would be required to detail a range of mitigating measures to reduce these impacts insofar as possible and to minimise highway impacts during the construction phase.
- 9.73 The proposed residential activity would create similar noise environment to that which currently exists. The proposed commercial use would need to be

constructed to suitable standard to safeguard internal noise, ventilation and extracts. Furthermore regard would need to be given to hours of use and overall general operation in order to safeguard neighbouring amenity (to be controlled through conditions of hours of use and an updated delivery and servicing plan). Environmental officers consider that the proposal would need to follow the recommendations, proposal and specification of the applicant's acoustic report to be controlled by condition.

Impact on the Surrounding Environment

Microclimate

- 9.74 The applicants have submitted an independent qualitative assessment of the likely wind conditions around the scheme. The wind assessment considered the existing conditions surrounding the site and the affect the development may cause. The meteorological data indicates that prevailing winds blow from the south-west throughout with secondary winds blowing from the north east during the spring. Winds from other directions do occur, and are considered within the assessment; however, their impact tend to be low, due to being relatively infrequent (compared to the prevailing directions).
- 9.75 The report identifies that all thoroughfares would have suitable wind conditions for the intended use and would not require mitigation measures. The wind microclimate at ground level is expected to be suitable for sitting to standing use during the windiest season, with no instances of strong winds likely to occur at the site or in the surrounding area. It is therefore suitable for intended pedestrian use.
- 9.76 The entrance to the commercial unit on the south-west corner of the development would be expected to have strolling wind conditions during the windiest season. The report suggests mitigation measures such as setting back the entrance point by at least 1.5m. All other entrances would be expected to have standing or calmer wind conditions during the windiest season which is suitable for the intended use and would not require mitigation measures. All balconies and terraces (including external amenity areas at levels four, seven and nine) would be expected to have standing to sitting wind conditions during summer season which is suitable for the intended use and would not require mitigation measures. Officers accept the findings of the wind report. The Lawson method is generally considered as the model to establish suitable pedestrian conditions. Given the report findings, the surrounding environment and limited impact officers are satisfied that proposal would not adversely impact on pedestrian movement subject to appropriate mitigation along this part of Bensham Lane. A precommencement condition is recommended to ensure further wind analysis and any mitigation measures are outlined in the landscaping scheme.

Land Contamination

9.77 An Independent assessment of the applicants Phase 1 contamination report has identified the site as previously used for motor vehicles prior to its storage activity. The site displays a low to moderate risk to potential occupiers and ground water receptors. Therefore given the sensitivity of the proposed development a Phase 2 Intrusive Investigation should be undertaken. This should include chemical analysis of soil and groundwater, in conjunction with a programme of hazardous

gas monitoring to be undertaken, assessed and approved by the LPA prior to the commencement of work on-site, to demonstrate its suitability for residential use. This is proposed to be secured via conditions.

Air Quality

9.78 The site is in an Air Quality Management Area (AQMA). The submitted air quality assessment states that there would be no exceedances of either short term objectives for NO2 and that the development would be neutral in terms of construction and transport impacts. The air quality assessment found that the implementation of a range of appropriate site management practices to control dust emissions would significantly reduce the potential for adverse dust effects associated with the various stages of the works. The report identifies that residual effects, effect of construction vehicles, overall operation effects and future concentrations would not be significant. However notwithstanding these findings in line with policy DM23 to promote high standards of development and construction throughout the Borough environmental officers require a contribution of £6,300 towards air quality improvements to mitigate against non-road transport emissions to be secured via the S.106 agreement.

Flood Risk and Sustainable Drainage

- 9.79 The application site is located within Flood Zone 1 and a low risk for surface water flooding. The submitted Flood Risk Statement sets out the strategy for managing roof runoff routed to site drainage, run off from soft and hard landscaping and inclusion of an attenuation tank routed to Thames Water sewers.
- 9.80 The submitted strategy and overall approach meet most of the LLFA requirements; water flows across the site, the impact of permeable surfaces on site, meeting greenfield run off rates, water storage capacity levels, long term storage requirements; benefits of drainage strategy and details of off-site works. However, further clarification and additional information is required. Most of the points refer to infiltration testing with clarification of drainage scheme flow rates. The applicants have agreed to a pre-commencement condition to undertake the onsite infiltration testing prior to works.
- 9.81 Thames Water have requested conditions concerning any potential piling on site and for the need for the applicants to apply for a ground water risk management permit (all of which are to be added). In addition to this various informatives advising the applicant on measures covering surface water, waste water network, sewage treatment with direct contact with Thames Water to minimise groundwater discharges into the public sewer are to be included. Officers consider that subject to the recommended conditions and informatives, the proposal would be acceptable in terms of drainage and flood risk.

Light Pollution

9.82 To avoid excessive light pollution, a condition is recommended requiring external lighting, including details of how it would minimise light pollution.

Sustainable Design

9.83 The Council would seek new homes to meet the needs of residents over a lifetime and be constructed using sustainable measures to reduce carbon

emissions. In line with Policy SI 2 of the London Plan and SP6.2 of the CLP (2018) the development proposals should make the fullest contribution to minimising carbon dioxide emissions (in major developments this must be zero carbon). The applicant's energy statement confirms that 35% minimum carbon reduction based on the SAP report of 2012 to ensure emissions over Part L 2013 as identified under the London Plan 2021 and CLP 2018. The remaining CO2 emissions to be offset through a financial contribution.

- 9.84 The development includes improvements in accordance with the energy hierarchy 'Lean, Clean, Green' outlined in Policy SI2 of the London Plan (2021) by providing high levels of building fabric, airtightness, reduction in thermal bridging, energy efficient lighting and system controls, mechanical ventilation controls, roof mounted air source heat pumps a communal photovoltaic panel system installed on the upper most of the roof area with commercial area benefiting from air to air VRF heating and cooling system. The proposed rooftop solar panels can be supported in principle, subject to further details provided by condition, including its visual impact from the streetscene, and townscape view to ensure that there is no addition to the perceived height of the building. With respect to "Be Lean" the proposal demonstrates a 10% and 17% reduction from energy efficiency measures for residential and non-residential elements respectively in accordance with London plan policy. In addition to "Be Clean, Be Green' the proposal includes an ambient loop distribution network (with heat pumps) with connections should a district heating network become available in the future. The non- residential space will also be fed by the communal heating system. Details of the heat pumps would ensure that the proposal complies with London Plan guidance.
- 9.85 In line with Policy S12 the applicants have submitted a Whole Life Carbon Assessment which sets out the requirements to calculate and reduce Carbon emissions. This report captures the likely operational emissions, from construction over the entirety of the buildings life. This identifies the minimum requirements in respect to the building substructure, superstructure, product stage, construction stage, replacement stage and operational energy use at design stage prior to technical design. The report outlines a potential saving of 339.4 599 tonnes of residual carbon. A condition requiring that the proposal adopts the strategy should ensure significant carbon reduction on this site.
- 9.86 The scheme is expected to achieve at least 70% reduction in "Be Lean", 68% reduction in "Be Clean" and 50% reduction in "Be Green" measures; through the combination of energy demand reduction measures and the heat Network and CO2 emissions shortfall. The shortfall would be covered by a carbon offset payment of £54,580 in accordance with GLA rate of £95 per tonne which would be secured through the S.106 agreement and will be used towards funding offsite energy efficiency projects within Croydon. Furthermore the applicants state that the proposal would also meet the minimum water efficiency standard of 110 litres per head per week.
- 9.87 In line with reducing waste (and policy SI7 London Plan 2021) the applicant has produced a circular economy statement which identifies steps towards reuse of materials; reduction in construction material demands, waste management, waste generation and performance management. The GLA has stated that the

submitted statement outlines how these targets can be achieved and concludes that the approach aligns with the circular economy guidelines. A condition requiring the proposal is in accordance with the statement findings would ensure the proposal would accord with this requirement.

Transport, Parking and Highways

9.88 The site has a Public Transport Accessibility Level (PTAL) of 5 very good (on a scale of 0-6b, where 6b is the most accessible). The site is well served by public transport, 71m north of London Road which is part of the Transport for London (TFL) Strategic Road Network which provides a number of bus routes. The site is located 100m north of the District Centre which contains a number of local amenities/shops. The site is in close proximity to West Croydon Station (850m) and lies within CPZ North which is operational Mon-Sat 9am-5pm with waiting restrictions in front of the site operating between the same hours; but no loading restrictions exist.

<u>Parking</u>

- 9.89 Due to the high PTAL, 4 car parking spaces are provided (3 accessible/disabled parking spaces and 1 car club vehicle spaces). The development is to be car-free which is welcomed by the GLA, TfL and considered acceptable by officers. The proposal provides accessible parking spaces above the 3% required under the London Plan. The GLA requirement to extend this level to 10% through off site provision (if required) would be secured through a contribution for on-street disabled parking to be secured through s.106 agreement, the cost to be agreed with Transport officers. The applicants have provided swept path manoeuvres to the proposed parking spaces to demonstrate that vehicles can access and egress the site safely in forward gear.
- 9.90 Policy SP8.12 of CLP (2018) encourages the delivery of electric vehicle charging infrastructure throughout the borough to improve air quality and decarbonise private transportation over the plan period. In line with this policy the 4 car parking spaces would be provided with active EVCP's, which would be conditioned.
- 9.91 The applicants transport assessment differs from officers' view in relation to possible trip generation associated with the site. The applicants have however provided further information clarifying the proposed commercial/community uses associated with the site. Officers agree that a condition restricting the proposed uses to Classes E(g) ii, iii, F1 and F2 (excluding place of worship) only should ensure that no other uses would be permitted without appropriate assessment on the transport network.

Cycle storage

9.92 Officers are satisfied with the level of cycle storage provided which has been increased to the 110 spaces required by TfL together with staff storage and visitor cycle parking in line London Plan requirements. Details of cycle storage would confirm dimensions in all core areas, including aisle widths and identify the type of stands (for larger bikes) proposed and ensure a mix of Sheffield Stands. The applicants have confirmed that there will be no two tier racks. Electric sockets and a repair area for cycles with a pump etc will be required in the store or adjacent area the details to be secured by condition. The staff cycle store is

welcomed and the condition would ensure that its meet the same criteria as the residential store in terms of type of racks used widths of aisles and doors etc.

Refuse and recycling storage

9.93 In line with Council policy DM13 of CLP (2018) refuse storage is shown on the ground floor for the residential and commercial elements. The commercial element will require a separate trade refuse agreement, to be secured by condition. The furthest bin in the residential refuse store is within the 20m drag distance to the public highway for collection. A refuse management plan will need to be put in place prior to commencement of the development confirming the residential bin sizes/capacity and commercial collection details. A 10sq.m are for bulky goods area is provided and considered acceptable. There will be a requirement for a dropped kerb to facilitate to facility the collection of the bins however this will form part of the section 278 highways agreement.

Deliveries and servicing

9.94 The applicants have proposed that delivery and servicing for the commercial premises will take place from the north of the site. In accordance with GLA and TfL comments a detailed delivery and service plan confirming both residential and commercial uses identifying vehicle drop off/access points; number of trips and regard to current delivery and waiting restrictions would need to be submitted to the LPA for approval prior to occupation to ensure an acceptable arrangement.

Highway improvements

9.95 Any new crossovers would need be reconstructed to current standards, and be no wider than 5-5.5m in width. Details of the proposed crossovers including vehicular and pedestrian sightlines will need to be provided prior to commencement. The applicants have agreed that all existing crossovers that are not to be reused will be removed as part of a s278 agreement at their cost. A condition survey of the public highway will be required prior to any works commencing on site. The improvement of the area of pavement immediately in front of the site (including paving material/design) would be secured through the s106 agreement through both the public realm schedule and will require engagement with highways and a highways agreement.

Sustainable transport

9.96 Policy SP8.13 of the CLP (2018) requires new development to contribute to the provision of electric vehicle charging infrastructure, car clubs and car sharing schemes, as well as promoting sustainable transport options such as cycling. The applicants have agreed to £37,000 in addition to 1 on site car club, 3 year car club memberships for future residential occupiers and 1 years membership for commercial operator to be secured through the s106 towards improvements towards sustainable transport. Furthermore, the s106 will remove access to all types of parking permits and contracts in council run car parks for the site as per policies in the Local Plan.

Other Planning Issues

9.97 A TV and Radio signal impact assessment shall be secured via s.106 to ensure that there is no interference to the reception of digital terrestrial television services or digital satellite television services within an agreed survey area.

- 9.98 In order to ensure that the benefits of the proposed development (including those required to mitigate the harm caused) reach local residents who may be impacted indirectly or directly by the proposal's impacts a contribution for skills, training and employment strategy for the construction phase of £27,500 and given the commercial unit also for the operational phase of £3,984, to be secured through s.106 obligation.
- 9.99 The development is liable for a Community Infrastructure Levy (CIL) payment to ensure that development contributes to meeting the need for physical and social infrastructure, including educational and healthcare facilities across the borough.

Conclusion

- 9.100 The proposed development would introduce a significant amount of new housing, including a mix of unit sizes and genuinely affordable housing in the form of London Affordable Rent units, as well as Shared Ownership units. In addition the scheme would provide an improved commercial unit with increased employment potential. The proposed development is of a high quality design and would ensure a good standard of accommodation for new residents and their neighbours. The development would be car-free, environmentally sustainable and would comply with the aspirations of the Development Plan in this regard. The proposal constitutes a strict departure based on height, but this is clearly outweighed by other material considerations. The residual planning impacts would be adequately mitigated by the recommended s.106 obligations and planning conditions.
- 9.101 All other relevant policies and considerations, including equalities, have been taken into account.
- 9.102 It is recommended that planning permission is granted in line with the officer recommendation for the reasons summarised in this report.

Appendices

AP1: Drawing numbers

- BEN-AST-XX-XX-DR-A 01 0000 Site location plan Existing
- BEN-AST-XX-XX-DR-A 01 0600 Site location plan Proposed
- BEN-AST-XX-B1-DR-A 01 0709 Proposed Plan B01
- BEN-AST-XX-00-DR-A 01 0710 Proposed Plan L00
- BEN-AST-XX-01-DR-A 01 0711 Proposed Plan L01
- BEN-AST-XX-02-DR-A 01 0712 Proposed Plan L02
- BEN-AST-XX-03-DR-A 01 0713 Proposed Plan L03
- BEN-AST-XX-04-DR-A 01 0714 Proposed Plan L04
- BEN-AST-XX-05-DR-A 01 0715 Proposed Plan L05
- BEN-AST-XX-06-DR-A 01 0716 Proposed Plan L06
- BEN-AST-XX-07-DR-A 01 0717 Proposed Plan L07
- BEN-AST-XX-08-DR-A 01 0718 Proposed Plan L08
- BEN-AST-XX-09-DR-A 01 0719 Proposed Plan L09
- BEN-AST-XX-10-DR-A 01 0720 Proposed Plan L10
- BEN-AST-XX-RF-DR-A 01 0721 Proposed Roof Plan
- BEN-AST-XX-XX-DR-A 01 0800 Proposed Elevations
- BEN-AST-XX-XX-DR-A 01 0801 Proposed Elevations Northeast, Southwest and Southeast
- BEN-AST-XX-XX-DR-A 01 0900 Proposed Sections

Landscape Plans

- BEN-AST-XX-00-DR-L 01 5710 Proposed Ground Floor Plan
- BEN-AST-XX-ZZ-DR-L 01 5711 Proposed Roof levels Plan
- BEN-AST-XX-ZZ-DR-L 01 5712 Proposed Planting Plan
- BEN-AST-XX-ZZ-DR-L 01 5713 Proposed Tree Plan

AP2: Planning Policies and Guidance

The following lists set out the most relevant policies and guidance, although they are not exhaustive and the provisions of the whole Development Plan apply (in addition to further material considerations).

London Plan (2021)

- GG2 Making best use of land
- GG4 Delivering homes Londoners need
- D1 London's form, character and capacity for growth
- D3 Optimising site capacity through the design-led approach
- D4 Delivering good design
- D5 Inclusive design
- D6 Housing quality and standards
- D7 Accessible housing
- D8 Public realm
- D9 Tall buildings
- D10 Basement Development
- D11 Safety, security and resilience to emergency
- D12 Fire safety
- D13 Agent of Change

- H1 Increasing housing supply
- H2 Small sites
- H4 Delivering affordable housing
- H5 Threshold approach to applications
- H6 Affordable housing tenure
- H10 Housing size mix
- G5 Urban greening
- G6 Biodiversity and access to nature
- G7 Trees and woodlands
- S4 Play and informal recreation
- SI1 Improving air quality
- SI2 Minimising greenhouse gas emissions
- SI5 Water infrastructure
- SI7 Reducing waste and supporting the circular economy
- SI12 Flood risk management
- SI13 Sustainable drainage
- T4 Assessing and mitigating transport impacts
- T5 Cycling
- T6 Car parking
- T6.1 Residential parking
- T7 Deliveries, servicing and construction

Croydon Local Plan (2018)

Strategic Policies:

- SP2 Homes
- SP3 Employment
- SP4 Urban design and local character
- SP6 Environment and Climate Change
- SP8 Transport and communication

Local Plan Policies:

- DM1 Homes
- DM8 Development in edge of centre and out of centre locations
- DM10 Design and character
- DM13 Refuse and recycling
- DM14 Public art
- DM15 Tall and large buildings
- DM23 Development and construction
- DM25 Sustainable drainage systems
- DM27 Protection and enhancing biodiversity
- DM28 Trees
- DM29 Promoting sustainable travel and reducing congestion
- DM30 Car and cycle parking in new development

Place Specific Policy

• DM36 Broad Green and Selhurst

Supplementary planning Guidance SPG

- London Housing SPG, March 2016.
- Homes for Londoners: Affordable Housing and Viability SPG, August 2017.
- National Technical Housing Standards, 2015.
- National Planning Practice Guidance, 2014.
- Supplementary Planning Document (SPD2) Suburban Design Guide 2019.
- Accessible London: Achieving an Inclusive Environment (October 2014)
- The control of dust and emissions during construction and demolition (July 2014)
- Character and Context (June 2014)
- Sustainable Design and Construction (April 2014)
- Play and Informal Recreation (September 2012)
- All London Green Grid (March 2012)
- Planning for Equality and Diversity in London (October 2007) Croydon
- SPG12 Landscaping Design
- Public realm Design Guide 2019
- Section 106 Planning obligations in Croydon and their relationship to the community infrastructure levy

AP3: Daylight to existing buildings

The BRE Guidelines stipulate that the diffuse daylighting of the existing building may be adversely affected if either: the vertical sky component (VSC) measured at the centre of an existing main window is less than 27%, and less than 0.8 times its former value (or reduced by more than 20%) known as "the VSC test" or the area of the working plane in a room which can receive direct skylight is reduced to less than 0.8 times its former value known as the "daylight distribution" (DD) test.

Sunlight to existing buildings

The BRE Guidelines stipulate that the sunlight of an existing window may be adversely affected if the centre of the window: receives less than 25% of annual probable sunlight hours (APSH), or less than 5% of annual winter probable sunlight hours between 21 September and 21 March (WPSH); and receives less than 0.8 times its former sunlight hours (or a 20% reduction) during either period; and has a reduction in sunlight received over the whole year greater than 4% of annual

probable sunlight hours. If one of the above tests is met, the dwelling is not considered to be adversely affected.

This page is intentionally left blank

PLANNING COMMITTEE AGENDA

PART 8: Other Planning Matters

1 INTRODUCTION

- 1.1 In this part of the agenda are reports on planning matters, other than planning applications for determination by the Committee and development presentations.
- 1.2 Although the reports are set out in a particular order on the agenda, the Chair may reorder the agenda on the night. Therefore, if you wish to be present for a particular application, you need to be at the meeting from the beginning.
- 1.3 The following information and advice applies to all those reports.

2 FURTHER INFORMATION

2.1 Members are informed that any relevant material received since the publication of this part of the agenda, concerning items on it, will be reported to the Committee in an Addendum Update Report.

3 PUBLIC SPEAKING

3.1 The Council's constitution only provides for public speaking rights for those applications being reported to Committee in the "Planning Applications for Decision" part of the agenda. Therefore reports on this part of the agenda do not attract public speaking rights.

4 BACKGROUND DOCUMENTS

4.1 For further information about the background papers used in the drafting of the reports in part 7 contact Mr P Mills (020 8760 5419).

5 **RECOMMENDATION**

5.1 The Committee to take any decisions recommended in the attached reports.

This page is intentionally left blank

Agenda Item 8.1

Decisions (Ward Order) since last Planning Control Meeting as at: 31st August 2021

Bernard Weatherill House 8 Mint Walk Croydon CR0 1EA

DEVELOPMENT MANAGEMENT - PLACE DEPARTMENT

DELEGATED PLANNING DECISIONS (Ward Order)

The following is a list of planning applications determined by the Head of Development Management under delegated powers since the last meeting of the Planning Committee.

16.08.2021 to 27.08.2021

Note: This list also includes those decisions made by Planning Committee and released in this time frame as shown within the level part of each case.

NOTE: The cases listed in this report can be viewed on the Council's Website.

Please note that you can also view the information supplied within this list and see more details relating to each application (including the ability to view the drawings submitted and the decision notice) by visiting our Online Planning Service at the Croydon Council web site (www.croydon.gov.uk/onlineplans).

Once on the Council web page please note the further information provided before selecting the Public Access Planning Register link. Once selected there will be various options to select the Registers of recently received or decided applications. Also; by entering a reference number if known you are able to ascertain details relating to a particular application. (Please remember to input the reference number in full by inserting any necessary /'s or 0's)

Ref. No. : 21/01446/CAT Location : 9 Havelock Road Croydon CR0 6QQ Ward :Addiscombe EastType:Works to Trees in aConservation Area

Proposal : T1 Oak. Reduce the regrowth by approximately 2 meters to suitable growth points to maintain the tree within its environment. T2 Eucalyptus. Reduce crown of tree by 3 meters, to suitable growth points to maintain the tree within its environment. T3 and T4 Holly. Reduce crown by 3 meters, trim and reshape to maintain the tree within its environment.

Date Decision: 24.08.21

No objection (tree works in Con Areas)

Level:	Delegated Business Meeting			
Ref. No. : Location :	21/02167/HSE 101 Bingham Road Croydon CR0 7EL	Ward : Type:	Addiscombe East Householder Application	
Proposal :	Erection of a single storey rear extension to the	e house		
Date Decision:	26.08.21			
Permission Ref	fused			
Level:	Delegated Business Meeting			
Ref. No. : Location :	21/02264/HSE 24 Ashburton Avenue Croydon CR0 7JE	Ward : Type:	Addiscombe East Householder Application	
Proposal :	Demolition and erection of single storey rear ex	tension		
Date Decision:	26.08.21			
Permission Gra	anted			
Level:	Delegated Business Meeting			
Ref. No. : Location :	21/02784/HSE 108 Outram Road Croydon CR0 6XF	Ward : Type:	Addiscombe East Householder Application	
Proposal :	Erection of single storey side/rear extension and construction of loft conversion with rooflights in the front and side roofslope and dormer in the rear slope.			
Date Decision:	27.08.21			
Permission Gra	anted			
Level:	Delegated Business Meeting			

Ref. No. : Location :	21/02881/FUL 199A Lower Addiscombe Road Croydon CR0 6RA	Ward : Type:	Addiscombe East Full planning permission		
Proposal :	Alterations, Erection of Dormer Loft Extension in Rear Roof Slope.				
Date Decision:	23.08.21				
Permission Gra	anted				
Level:	Delegated Business Meeting				
Ref. No. : Location : Proposal :	21/03009/HSE 19 East India Way Croydon CR0 6NZ Conversion of the garage into a habitable room extension	Ward : Type: and a par	Addiscombe East Householder Application		
Date Decision:	27.08.21				
Permission Gra	anted				
Level:	Delegated Business Meeting				
Ref. No. : Location : Proposal :	21/03210/HSE 58 Pagehurst Road Croydon CR0 6NR Erection of single storey rear extension	Ward : Type:	Addiscombe East Householder Application		
Date Decision:	20.08.21				
Permission Gra	anted				
Level:	Delegated Business Meeting				
Ref. No. : Location :	21/03469/HSE 8 Havelock Road Croydon CR0 6QP	Ward : Type:	Addiscombe East Householder Application		
Proposal :	Double hip to gable roof extension with rear do	rmer and r	oof lights on front slope.		
Date Decision:	24.08.21				
Permission Re	fused				
Level:	Delegated Business Meeting				

Ref. No. : Location :	21/03731/GPDO 67 Cedar Road Croydon CR0 6UJ	Ward : Type:	Addiscombe West Prior Appvl - Class A Larger House Extns
Proposal :	Erection of a single storey rear extension proje original house with a height to the eaves of 2.8 metres	-	
Date Decision:	25.08.21		
Prior Approva	No Jurisdiction (GPDO)		
Level:	Delegated Business Meeting		
Ref. No. : Location :	21/03796/GPDO 9 Fullerton Road Croydon CR0 6JD	Ward: Type:	Addiscombe West Prior Appvl - Class A Larger House Extns
Proposal :	Erection of single storey rear extension projec height of 3.36 metres	ting out 5.7	186metres with a maximum
Date Decision:	24.08.21		
Prior Approva	No Jurisdiction (GPDO)		
Level:	Delegated Business Meeting		
Ref. No. : Location :	21/04187/NMA 59 - 61 Addiscombe Road Croydon CR0 6SD	Ward : Type:	Addiscombe West Non-material amendment
	59 - 61 Addiscombe Road Croydon	Type: positioning lterations, ft tower, fro	Non-material amendment and extension layout) attached erection of third floor and partial ont extension and a three storey
Location :	59 - 61 Addiscombe Road Croydon CR0 6SD Non-material amendment (to change window to planning permission ref 17/04442/FUL for A fourth floor within the roof space, four storey li	Type: positioning lterations, ft tower, fro	Non-material amendment and extension layout) attached erection of third floor and partial ont extension and a three storey
Location : Proposal :	59 - 61 Addiscombe Road Croydon CR0 6SD Non-material amendment (to change window to planning permission ref 17/04442/FUL for A fourth floor within the roof space, four storey li side/rear extension with undercroft vehicular a	Type: positioning lterations, ft tower, fro	Non-material amendment and extension layout) attached erection of third floor and partial ont extension and a three storey
Location : Proposal : Date Decision:	59 - 61 Addiscombe Road Croydon CR0 6SD Non-material amendment (to change window to planning permission ref 17/04442/FUL for A fourth floor within the roof space, four storey li side/rear extension with undercroft vehicular a	Type: positioning lterations, ft tower, fro	Non-material amendment and extension layout) attached erection of third floor and partial ont extension and a three storey

Location :	28 - 30 Addiscombe Grove Croydon CR0 5LP	Туре:	Non-material amendment
Proposal :	Non-material amendment (changes to a Permission 17/02680/FUL for Demolitic and redevelopment of the sites for a pa residential dwellings (Class C3) and a s landscaping, cycle and car parking facil	on of existing build rt 9, 20 and 21 st single storey sub-	dings including parking garage orey building comprising 153 station; hard and soft
Date Decision:	24.08.21		
Approved			
Level:	Delegated Business Meeting		
Ref. No. : Location :	21/02484/HSE 41 Beechwood Avenue Thornton Heath CR7 7DZ	Ward : Type:	Bensham Manor Householder Application
Proposal :	Demolition and erection of single storey	rear extension.	
Date Decision:	27.08.21		
Permission Gr	anted		
Level:	Delegated Business Meeting		
Ref. No. : Location :	21/02577/DISC Bensham House 324 Bensham Lane Thornton Heath CR7 7EQ	Ward : Type:	Bensham Manor Discharge of Conditions
Proposal :	Discharge of Conditions 2, 7 and 14 att for Variation to Condition 26 - List of Ap 16/06483/FUL for Demolition of existing (including lower ground floor) fronting B of three storey terrace building (includin up to 7 townhouses, formation of vehice street parking, provision of associated r	proved Drawings buildings, erective ensham Lane co ng lower ground fl ular accesses and	- of planning permission on of a six storey building mprising up to 34 flats, erection oor) comprising up to 6 flats an d provision of associated off-
Date Decision:	23.08.21		
Part Approved	/ Part Not Approved		
Level:	Delegated Business Meeting		

Location :	65 Brigstock Road	Type:	Discharge of Conditions
	Thornton Heath		
	CR7 7JH		
Proposal :	Details pursuant to condtion 2 (landscaping) in	respect to	p planning permission
	15/05548/p for erection of a lower ground floor	and upper	ground floor side extension,
	rear extension a lower ground, ground and first	floors and	l construction of dormer
	extension in rear roof slope, together with lower ground floor light wells; conversion to		
	form 2 three bedroom, 1 studio flat, 3 one bedro	oom and 1	two bedroom flats

Date Decision: 17.08.21

Approved

Level:	Delegated Business Meeting		
Ref. No. :	21/03013/FUL	Ward :	Bensham Manor
Location :	327 Bensham Lane Thornton Heath CR7 7ER	Туре:	Full planning permission
Proposal :	Proposed change of use of the ground (other than health or medical services bedroom unit.		

Date Decision: 17.08.21

Permission Refused

Level:	Delegated Business Meeting		
Ref. No. :	21/03496/LP	Ward :	Bensham Manor
Location :	27 Norman Road Thornton Heath CR7 7ED	Туре:	LDC (Proposed) Operations edged
Proposal :	Erection of rear dormer extension, single-store rooflights in front roofslope.	ey rear exte	ension and installation of 3
Date Decision:	20.08.21		
Lawful Dev. Ce	ert. Granted (proposed)		
Level:	Delegated Business Meeting		
Ref. No. :	21/00889/HSE	Ward :	Broad Green
Location :	15 Martin Crescent Croydon	Type:	Householder Application

CR0 3JQ Proposal : Increase in roof height, erection of a hip to gable, dormer in rear roof slope and roof lights in front roof slope

Date Decision: 18.08.21

Permission Refused

Level:	Delegated Business Meeting		
Ref. No. :	21/02679/LE	Ward :	Broad Green
Location :	77 Nova Road	Type:	LDC (Existing) Use edged
2000410111	Croydon	.) 0.	
	CR0 2TN		
Proposal :	Application for the issue of a certificate of law	ful use of th	ne building as a large HMO
Date Decision:	24.08.21		
Withdrawn app	lication		
Level:	Delegated Business Meeting		
Ref. No. :	21/03137/HSE	Ward :	Broad Green
Location :	140 Handcroft Road	Type:	Householder Application
	Croydon	.)	
	CR0 3LE		
Proposal :	Erection of single storey side/rear extension.		
Date Decision:	23.08.21		
Permission Re	fused		
Level:	Delegated Business Meeting		
Ref. No. :	21/03305/HSE	Ward :	Broad Green
Location :	96 Onslow Road	Type:	Householder Application
	Croydon CR0 3NL		
Proposal :	Alterations, erection of two-storey side extens	ion. sinale-	storev side/rear extension and
· · · · · · · · · · · · · · · · · · ·	installation of 1 rooflight in front roofslope.	,	,
Date Decision:	17.08.21		
Permission Gra	anted		
Level:	Delegated Business Meeting		
	04/00054/1105		
Ref. No. : Location :	21/03351/HSE 18 Montague Road	Ward :	Broad Green
	18 Montague Road Croydon	Туре:	Householder Application
	CR0 3SS		
Proposal :	Loft conversion, with rooflights in the front roo extension.	f slope anc	l single storey rear/side
Date Decision:	26.08.21		

Permission Granted

	Delegated Business Meeting		
Ref. No. : Location :	21/03379/LP 41 Lennard Road Croydon CR0 2UL	Ward : Type:	Broad Green LDC (Proposed) Operations edged
Proposal :	Erection of front porch		
Date Decision:	25.08.21		
Lawful Dev. Ce	ert. Granted (proposed)		
Level:	Delegated Business Meeting		
Ref. No. : Location :	21/03417/GPDO 3 Churchill Mews 137 Dennett Road Croydon CR0 3JH	Ward : Type:	Broad Green Prior Appvl - Class O offices to houses
Proposal :	Prior approval application for change of use front dwellinghouse (Class C3).	om office (Class E) to a 2 bedroom
Date Decision:	19.08.21		
(Approval) refu	lood		
	iseu		
Level:	Delegated Business Meeting		
Level: Ref. No. : Location : Proposal :		Ward : Type:	Broad Green Householder Application
Ref. No. : Location :	Delegated Business Meeting 21/03432/HSE 24 Grafton Road Croydon CR0 3RP		
Ref. No. : Location : Proposal :	Delegated Business Meeting 21/03432/HSE 24 Grafton Road Croydon CR0 3RP Erection of single storey side/rear extension 19.08.21		
Ref. No. : Location : Proposal : Date Decision:	Delegated Business Meeting 21/03432/HSE 24 Grafton Road Croydon CR0 3RP Erection of single storey side/rear extension 19.08.21		

Proposal : Erection of a single storey rear extension projecting out 3.5 metres from the rear wall of the original house with a height to the eaves of 3 metres and a maximum overall height of 3 metres

Date Decision: 25.08.21

Prior Approval No Jurisdiction (GPDO)

Level:	Delegated Business Meeting		
Ref. No. : Location :	21/03636/LP 18 Stonecroft Way Croydon	Ward : Type:	Broad Green LDC (Proposed) Operations edged
Proposal :	CR0 3DG Erection of hip to gable roof extension to side roofslope, and Installation of three (3) rooflight		and dormer extension on rear
Date Decision:	18.08.21		
Lawful Dev. Ce	ert. Granted (proposed)		
Level:	Delegated Business Meeting		
Ref. No. :	19/04481/DISC	Ward :	Crystal Palace And Upper Norwood
Location :	2 Harold Road	Туре:	Discharge of Conditions
	Upper Norwood London		
Descal	SE19 3PU		
Proposal :	Discharge of Condition 13 (Contaminated land reference: 16/06374/FUL (Demolition of garage comprising 14 two bedroom and 1 one bedroot two-storey three bedroom houses with associa associated works).	ges. Erectio om flats. Er	on of four/ five/ six storey building rection of 2 three-storey and 11
Date Decision:	23.08.21		
Approved			
Level:	Delegated Business Meeting		
Ref. No. :	21/01842/FUL	Ward :	Crystal Palace And Upper Norwood

Location :	Flat 6 224 South Norwood Hill South Norwood London	Туре:	Full planning permission
Proposal :	SE25 6AS Alterations, including increasing the height of th a loft space into a roof terrace and the installati existing dwelling.		

Date Decision: 27.08.21

Permission Granted

Level:	Delegated Business Meeting		
Ref. No. :	21/02857/DISC	Ward :	Crystal Palace And Upper Norwood
Location :	53 Harold Road	Туре:	Discharge of Conditions
	Upper Norwood London		
	SE19 3SP		
Proposal :	Discharge of condition 3 attached to Planning F erection of first floor side/rear extension.	Permission	: 20/06416/HSE, for alterations,
Date Decision:	23.08.21		
Approved			
Level:	Delegated Business Meeting		
Ref. No. :	21/03266/LP	Ward :	Crystal Palace And Upper Norwood
Location :	4 Sunset Gardens	Туре:	LDC (Proposed) Operations
	South Norwood London		edged
	SE25 4AX		
Proposal :	Construction of hip to gable loft conversion and in the front roof slope.	l dormer in	rear roof slope and roof lights
Date Decision:	20.08.21		
Lawful Dev. Ce	rt. Granted (proposed)		
Level:	Delegated Business Meeting		
Ref. No. :	21/03286/NMA	Ward :	Crystal Palace And Upper
		waru :	Gryslai Falace Allu Upper

			Norwood
Location :	Land At Victory Place/ Carberry Road/ Carberry Works, Crystal Palace, SE19 3RU	Туре:	Non-material amendment

Proposal : Non-Material Amendments to Planning Permission 20/01004/CONR for Variation of Condition 22 - approved drawings- of Planning Permission 15/02658/P (by association with Refs: 17/04227/NMA &18/01817/NMA) for the demolition of some of the existing buildings on site and redevelopment and reuse to provide a mixed use scheme comprising retail within Class A1 (at ground floor level), flexible retail/office/studio space within Classes A1 and B1 (at ground floor level) including an element of D1 (community) use, restaurant/bar within Classes A3/A4 (at ground level), apart-hotel/hotel within Class C1 (at ground, 1st, 2nd & 3rd floor levels), office within Class B1 (at 1st & 2nd floor level), together with residential accommodation (Class C3) comprising a mix of 1 studio, 18 one bedroom, 9 two-bedroom and 5 three-bedroom flats (at 1st, 2nd and 3rd floor levels) and associated amenity space. Provision of a covered space for use as a market and entertainment space. Provision of associated disabled car parking, secure cycle storage and refuse/recycling storage areas.

Date Decision:	23.08.21
----------------	----------

Approved

Level:	Delegated Business Meeting		
Ref. No. :	21/03364/HSE	Ward :	Crystal Palace And Upper Norwood
Location :	126 Queen Mary Road Upper Norwood London SE19 3NP	Туре:	Householder Application
Proposal :	The erection of a single storey rear/side exte	nsion and fi	rst floor rear extension.
Date Decision:	23.08.21		
Permission Gr	anted		
Level:	Delegated Business Meeting		
Ref. No. :	21/03376/HSE	Ward :	Crystal Palace And Upper Norwood
Location :	12 High View Road Upper Norwood	Туре:	Householder Application
	London SE19 3SS		
Proposal :	Erection of rear roof extension		

Date Decision: 19.08.21

Permission Granted

Level:	Delegated Business Meeting		
Ref. No. :	21/03405/HSE	Ward :	Crystal Palace And Upper Norwood
Location :	Holmwood Mowbray Road Upper Norwood London SE19 2RJ	Туре:	Householder Application
Proposal :	Demolition of the existing garage and construc	ction of two	o storey side extension
Date Decision:	20.08.21		
Permission Gr	anted		
Level:	Delegated Business Meeting		
Ref. No. :	21/03526/CAT	Mond -	Crystal Dalage And Upper
Rel. No. :	2 1/03520/CAT	Ward :	Crystal Palace And Upper Norwood
Location :	132 Auckland Road Upper Norwood London SE19 2RQ	Type:	Works to Trees in a Conservation Area
Proposal :	T1 = Common yew, to be removed T2 = London plane, to be removed T3 = Holly, to be removed T4 = For reference only, Ash to remain T5 & T6 = Hollies to be removed Trees to be removed are mainly self-seeded, p	providing n	o visual amenity
Date Decision:	24.08.21		
No objection (1	tree works in Con Areas)		
Level:	Delegated Business Meeting		
Ref. No. :	21/03628/CAT	Ward :	Crystal Palace And Upper Norwood
Location :	25 Sylvan Road Upper Norwood London SE19 2RU	Туре:	Works to Trees in a Conservation Area

Proposal :	T1 - Decayed Lime: Fell T2 - Decayed Lime: Fell T3 - Lime: Repollard to historical points T4 - Willow: Fell T5 - Ash: Fell T6 - Sycamore: Remove 2x lowest limbs
	T7 - Lime: Remove 3 -4 lateral limbs facing no. 25 and cut back rest to give 1.5 - 1.8 Metre clearance to no. 27 T8 - Dead Elder: Fell
	G9 - 2x Limes: Repollard to historical pruning points T10 - Lime: Repollard to historical pruning points

Date Decision: 24.08.21

No objection (tree works in Con Areas)

Level: Delegated Business Meeting

Ref. No. : Location :	21/01649/DISC Car Park And Adjoining Land Lion Green Road Coulsdon CR5 2NL	Ward : Type:	Coulsdon Town Discharge of Conditions
Proposal :	Discharge of condition 8 (Noise Levels), 10 (N reductions), 23 (Flood Risk) and 26 (Contamir 17/06297/FUL for redevelopment of site to pro providing 96 one bedroom, 42 two bedroom at vehicular access, residential and town centre landscaping works and new private and public	nated Land ovide 5no. t nd 19 three car parking) attached to permission five, six, seven storey buildings e bedroom flats: provision of g spaces, hard and soft
Date Decision:	16.08.21		
Approved			
Level:	Delegated Business Meeting		
Ref. No. : Location : Proposal :	21/02583/FUL 2 Coniston Road Coulsdon CR5 3BS Proposed hip-to-gable roof alteration to the ex existing garage and erection of an attached tw dwelling with rear dormer.	0	0
Date Decision:	27.08.21		
Permission Re	fused 13		

Level:	Delegated Business Meeting		
Dof No. 1	21/02729/CONR	\ \ \	Couladon Town
Ref. No. : Location :	209 Chipstead Valley Road Coulsdon CR5 3BR	Ward : Type:	Coulsdon Town Removal of Condition
Proposal :	Variation of Conditions 2 (Approved Plans) 19/05713/FUL relating to demolition of exist storey side extension, part one part two stor rear roof slope to enlarge existing retail unit professional services (A2 Use Class) at first conversion of existing ancillary storage space	ing rear stora rey rear exter (A1 Use Clast t and second	age building, erection of a two nsion and dormer extension in ss) and form financial and
Date Decision:	24.08.21		
Permission Gr	anted		
Level:	Delegated Business Meeting		
		Ward :	Coulsdon Town
Ret No ·	21/03414/HSE		
Ref. No. : Location :	21/03414/HSE 16 Howard Road Coulsdon CR5 2EA	Туре:	Householder Application
	16 Howard Road	Type: a two storey s	Householder Application
Location :	16 Howard Road Coulsdon CR5 2EA Demolition of detached garage, erection of a	Type: a two storey s	Householder Application
Location : Proposal :	16 Howard Road Coulsdon CR5 2EA Demolition of detached garage, erection of rear extension, rear dormer and front porch 23.08.21	Type: a two storey s	Householder Application
Location : Proposal : Date Decision:	16 Howard Road Coulsdon CR5 2EA Demolition of detached garage, erection of rear extension, rear dormer and front porch 23.08.21	Type: a two storey s	Householder Application
Location : Proposal : Date Decision: Permission Gr a Level:	16 Howard Road Coulsdon CR5 2EA Demolition of detached garage, erection of rear extension, rear dormer and front porch 23.08.21 anted	Type: a two storey s	Householder Application
Location : Proposal : Date Decision: Permission Gr a	16 Howard Road Coulsdon CR5 2EA Demolition of detached garage, erection of rear extension, rear dormer and front porch 23.08.21 anted Delegated Business Meeting	Type: a two storey s . Creation of a	Householder Application side/rear extension, single store a side annexe
Location : Proposal : Date Decision: Permission Gr a Level: Ref. No. :	16 Howard Road Coulsdon CR5 2EA Demolition of detached garage, erection of a rear extension, rear dormer and front porch 23.08.21 anted Delegated Business Meeting 21/03537/TRE 1 Tickners Way Coulsdon Croydon	Type: a two storey s . Creation of a Ward : Type:	Householder Application side/rear extension, single store a side annexe Coulsdon Town Consent for works to protected trees
Location : Proposal : Date Decision: Permission Gr Level: Ref. No. : Location :	16 Howard Road Coulsdon CR5 2EA Demolition of detached garage, erection of a rear extension, rear dormer and front porch 23.08.21 anted Delegated Business Meeting 21/03537/TRE 1 Tickners Way Coulsdon Croydon CR5 3GG Sycamore - T1 - To crown lift mature sycam only.	Type: a two storey s . Creation of a Ward : Type:	Householder Application side/rear extension, single store a side annexe Coulsdon Town Consent for works to protected trees
Location : Proposal : Date Decision: Permission Gr Level: Ref. No. : Location : Proposal :	16 Howard Road Coulsdon CR5 2EA Demolition of detached garage, erection of a rear extension, rear dormer and front porch 23.08.21 anted Delegated Business Meeting 21/03537/TRE 1 Tickners Way Coulsdon Croydon CR5 3GG Sycamore - T1 - To crown lift mature sycam only. (TPO 25, 1993) 24.08.21	Type: a two storey s . Creation of a Ward : Type:	Householder Application side/rear extension, single store a side annexe Coulsdon Town Consent for works to protected trees

Ref. No. : Location :	21/04158/NMA 8 Downs Road Coulsdon CR5 1AA	Ward : Type:	Coulsdon Town Non-material amendment
Proposal :	Demolition of existing lean to and wc and erec (amendment to application 20/06187/HSE)	tion of sing	gle storey side/rear extension
Date Decision:	16.08.21		
Approved			
Level:	Delegated Business Meeting		
Ref. No. : Location : Proposal :	21/00728/DISC 25A - 27 Tamworth Place Croydon CR0 1RL Discharge of condition 9 (cycle storage) pursus	Ward : Type: ant to plan	Fairfield Discharge of Conditions ning permission 20/00206/FUL.
Date Decision:	25.08.21		
Approved			
Level:	Delegated Business Meeting		
Ref. No. : Location :	21/01459/DISC Land Adjoining East Croydon Station, Bounded By George Street (Including 1-5 Station Approach), Dingwall Road, (Including The Warehouse Theatre), Lansdowne Road And Including Land To The North Of Lansdowne Road, Croydon	Ward : Type:	Fairfield Discharge of Conditions

Proposal : Discharge of Condition 16 (Delivery and servicing management plan) in respect of Plot B04/B05 attached to planning permission 20/01503/CONR for development without compliance with conditions 7 (approved plans), 71 (B04 wind mitigation), 72 (B04 design details), 73 (B05 reveal depths) and 74 (B05 design details) subject to which previous planning permission 11/00631/P (The erection of five buildings with a minimum floor area of 53,880 sq metres and maximum of 62,080 sq metres to provide a minimum of 550 and a maximum of 625 residential units; erection of up to 6 buildings for class B1 use for a minimum of 88,855 sq metres and a maximum of 151, 420 sq metres; provision of a minimum of 7285 sq metres and a maximum of 10,900 sq metres of retail (class A1-A5 floorspace); provision of a maximum of 400 sq metres of community use (class D1); provision of a replacement theatre of 200 seats; provision of energy centre and estate management facilities; formation of vehicular accesses and provision of pedestrian routes public open space and car parking not to exceed 256 parking spaces) was granted to allow for a revised office building across plots B04 and B05. (This application is accompanied by an Environmental Statement Addendum)

Date Decision: 16.08.21

Approved

Level:	Delegated Business Meeting		
Ref. No. :	21/02249/DISC	Ward :	Fairfield
Location :	Sydenham Court	Type:	Discharge of Conditions
	52 Sydenham Road		
	Croydon		
	CR0 2EF		
Proposal :	Details pursuant to Conditions 4 (landscapir	ng), 7 (parkin	ig), 12 (external lighting) ref
·	19/04764/ful granted for The proposed dem	olition of the	existing buildings followed by the
	re-development of a new residential develop		o o i
	storey's and 4 storey's respectively) contain		o .
	landscaping, courtyards, cycle and vehicle p	•	-

Date Decision: 16.08.21

Part Approved / Part Not Approved

Level:	Delegated Business Meeting		
Ref. No. :	21/02688/FUL	Ward :	Fairfield
Location : Proposal :	Skyline Court 74 Park Lane Croydon CR0 1JH Remedial Works to External Cladding a	Type:	Full planning permission
Date Decision:	23.08.21		Ji Decking
Permission Gra	anted		
Level:	Delegated Business Meeting		
	10	6	

Ref. No. : Location :	21/03191/DISC 39A & 39B Chatsworth Road Croydon CR0 1HF	Ward : Type:	Fairfield Discharge of Conditions
	CR0 1HF		

Proposal : Discharge of Conditions 6 and 12 attached to Planning Permission 20/03443/FUL for Alterations to basement and ground floor internal layout to form 1 additional flat (in association with planning permission 18/05322/FUL and associated non-material amendment applications 20/00877/NMA and 20/03821/NMA for Demolition of existing buildings, erection of two storey building with accommodation in basement and in roofspace and comprising 8 flats provision of associated off-street parking to rear, provision of associated refuse storage and cycle storage to the rear.

Date Decision: 23.08.21

Part Approved / Part Not Approved

Level:	Delegated Business Meeting		
Ref. No. :	21/03214/FUL	Ward :	Fairfield
Location :	O/S 114 - 120 North End	Туре:	Full planning permission
	Croydon		
	CR9 1SH		
Proposal :	Proposed installation of 1no. new BT Street Hu plus the removal of associated BT kiosks	b, incorpo	rating 75" LCD advert screens
Date Decision:	26.08.21		
Permission Ref	fused		
Level:	Delegated Business Meeting		
Ref. No. :	21/03216/FUL	Ward :	Fairfield
Location :	O/S 83 - 85 North End	Туре:	Full planning permission
	Croydon		
	CR0 1TJ		
Proposal :	Proposed installation of 1no. new BT Street Hu	b, incorpo	rating 75" LCD advert screens
-	plus the removal of associated BT kiosks	-	-
Date Decision:	26.08.21		
Permission Re	fused		
Level:	Delegated Business Meeting		

Ref. No. :	21/03218/FUL	Ward :	Fairfield
Location :	O/S 44 - 46 North End	Type:	Full planning permission
	Croydon		
	CR0 1UG		
Proposal :	Proposed installation of 1no. new BT Street Hupplus the removal of associated BT kiosks	ıb, incorpo	rating 75" LCD advert screens

Date Decision: 26.08.21

Permission Refused

Level:	Delegated Business Meeting		
Ref. No. : Location :	21/03220/FUL Pavement O/S 5 - 9 North End Croydon CR0 1TY	Ward : Type:	Fairfield Full planning permission
Proposal :	Proposed installation of 1no. new BT Street Hupping plus the removal of associated BT kiosks	ıb, incorpo	rating 75" LCD advert screens
Date Decision:	26.08.21		
Permission Ref	fused		
Level:	Delegated Business Meeting		
Ref. No. : Location :	21/03226/FUL O/S 35 High Street Croydon CR0 1QB	Ward : Type:	Fairfield Full planning permission
Proposal :	Proposed installation of 1no. new BT Street Hu	ub, incorpo	rating 75" LCD advert screens
Date Decision:	26.08.21		
Permission Ref	fused		
Level:	Delegated Business Meeting		
Ref. No. : Location :	21/03232/FUL O/S 24 - 26 George Street Croydon CR0 1PB	Ward : Type:	Fairfield Full planning permission
Proposal :	Proposed installation of 1no. new BT Street Hu	ub, incorpo	rating 75" LCD advert screens
Date Decision:	26.08.21		
Permission Ref	fused		

Level:	Delegated Business Meeting		
Ref. No. : Location :	21/03267/DISC Sydenham Court 52 Sydenham Road Croydon CR0 2EF	Ward : Type:	Fairfield Discharge of Conditions
Proposal :	Details pursuant to Condition 19 (Fire Strate proposed demolition of the existing buildings residential development consisting of two se respectively) containing 43 new homes, new and vehicle parking with refuse areas.	followed by parate block	the re-development of a new (6 storeys and 4 storeys
Date Decision:	26.08.21		
Not approved			
Level:	Delegated Business Meeting		
Ref. No. : Location : Proposal :	21/03436/FUL Flat 1 10 Beech House Road Croydon CR0 1JP Alterations, installation of ground floor windo	Ward : Type: ww in side ele	Fairfield Full planning permission evation and installation of
·	replacement windows in side and front eleva		
Date Decision:	20.08.21		
Permission Gr	anted		
Level:	Delegated Business Meeting		
Ref. No. : Location :	21/03948/DISC Sydenham Court 52 Sydenham Road Croydon CR0 2EF	Ward: Type:	Fairfield Discharge of Conditions
Proposal :	Details pursuant to Condition 22 (Piling Meth 19/04764/FUL granted for Demolition of the development of a new residential development storeys and 4 storeys respectively) containing landscaping, courtyards, cycle and vehicle p	existing build ent consisting ng 43 new ho	dings followed by the re- g of two separate blocks(6 omes, new hard and soft
Date Decision:	16.08.21		
Approved			

Level:

Delegated Business Meeting

Ref. No. :	20/02074/FUL	Ward :	Kenley
Location :	Sycamores Kenley Lane	Type:	Full planning permission
	Kenley		
	CR8 5DF		
Proposal :	Demolition of existing single dwelling and associated vehicle and cycle parking, ref		
Date Decision:	16.08.21		
P. Granted with	n 106 legal Ag. (3 months)		
Level:	Planning Committee		
Ref. No. :	20/05210/CONR	Ward :	Kenley
Location :	90A Higher Drive	Type:	Removal of Condition
	Purley		
	CR8 2HJ		
		lition AA (floor) f	a = a + a + a + a + a + a + a + a + a +
Proposal :	Variation of Condition 2 (plans) and Cond	•	C <i>i</i>
Proposal :	Variation of Condition 2 (plans) and Cond linked to planning application for the 'Der	nolition of the ex	xisting dwelling and erection of a
Proposal :	Variation of Condition 2 (plans) and Cond	nolition of the ex x 3 bedroom fla	xisting dwelling and erection of a
Proposal :	Variation of Condition 2 (plans) and Cond linked to planning application for the 'Der four / five storey building comprising of 9	nolition of the ex x 3 bedroom fla	xisting dwelling and erection of a
Proposal : Date Decision:	Variation of Condition 2 (plans) and Cond linked to planning application for the 'Der four / five storey building comprising of 9	nolition of the ex x 3 bedroom fla	xisting dwelling and erection of a
	Variation of Condition 2 (plans) and Cond linked to planning application for the 'Der four / five storey building comprising of 9 refuse store, internal bike store and lands 16.08.21	nolition of the ex x 3 bedroom fla	xisting dwelling and erection of a
Date Decision: Permission Gr a	Variation of Condition 2 (plans) and Cond linked to planning application for the 'Der four / five storey building comprising of 9 refuse store, internal bike store and lands 16.08.21	nolition of the ex x 3 bedroom fla	xisting dwelling and erection of a
Date Decision: Permission Gra Level:	Variation of Condition 2 (plans) and Cond linked to planning application for the 'Der four / five storey building comprising of 9 refuse store, internal bike store and lands 16.08.21 anted Delegated Business Meeting	nolition of the ex x 3 bedroom fla scaping.'	xisting dwelling and erection of a atts together with car parking,
Date Decision: Permission Gra Level: Ref. No. :	Variation of Condition 2 (plans) and Cond linked to planning application for the 'Der four / five storey building comprising of 9 refuse store, internal bike store and lands 16.08.21 anted Delegated Business Meeting 21/00960/FUL	nolition of the ex x 3 bedroom fla scaping.' Ward :	kisting dwelling and erection of a ats together with car parking, Kenley
Date Decision: Permission Gra Level: Ref. No. :	Variation of Condition 2 (plans) and Cond linked to planning application for the 'Der four / five storey building comprising of 9 refuse store, internal bike store and lands 16.08.21 anted Delegated Business Meeting	nolition of the ex x 3 bedroom fla scaping.'	xisting dwelling and erection of a ats together with car parking,
Date Decision: Permission Gra Level: Ref. No. :	Variation of Condition 2 (plans) and Cond linked to planning application for the 'Der four / five storey building comprising of 9 refuse store, internal bike store and lands 16.08.21 anted Delegated Business Meeting 21/00960/FUL 10 Haydn Avenue Purley CR8 4AE	Nolition of the ex x 3 bedroom fla scaping.' Ward : Type:	kisting dwelling and erection of a sits together with car parking, Kenley Full planning permission
Date Decision: Permission Gra Level: Ref. No. : Location :	Variation of Condition 2 (plans) and Cond linked to planning application for the 'Der four / five storey building comprising of 9 refuse store, internal bike store and lands 16.08.21 anted Delegated Business Meeting 21/00960/FUL 10 Haydn Avenue Purley	Nolition of the ex x 3 bedroom fla scaping.' Ward : Type: of the site to an	kisting dwelling and erection of a tits together with car parking, Kenley Full planning permission outdoor nursery (use class D1),
Date Decision: Permission Gra Level: Ref. No. : Location : Proposal :	Variation of Condition 2 (plans) and Cond linked to planning application for the 'Der four / five storey building comprising of 9 refuse store, internal bike store and lands 16.08.21 anted Delegated Business Meeting 21/00960/FUL 10 Haydn Avenue Purley CR8 4AE Alterations including part change of use of	Nolition of the ex x 3 bedroom fla scaping.' Ward : Type: of the site to an	kisting dwelling and erection of a tits together with car parking, Kenley Full planning permission outdoor nursery (use class D1),
Date Decision:	Variation of Condition 2 (plans) and Cond linked to planning application for the 'Der four / five storey building comprising of 9 refuse store, internal bike store and lands 16.08.21 anted Delegated Business Meeting 21/00960/FUL 10 Haydn Avenue Purley CR8 4AE Alterations including part change of use of including the erection of three temporary 20.08.21	Nolition of the ex x 3 bedroom fla scaping.' Ward : Type: of the site to an	kisting dwelling and erection of a tits together with car parking, Kenley Full planning permission outdoor nursery (use class D1),
Date Decision: Permission Gra Level: Ref. No. : Location : Proposal : Date Decision: Permission Gra	Variation of Condition 2 (plans) and Cond linked to planning application for the 'Der four / five storey building comprising of 9 refuse store, internal bike store and lands 16.08.21 anted Delegated Business Meeting 21/00960/FUL 10 Haydn Avenue Purley CR8 4AE Alterations including part change of use of including the erection of three temporary 20.08.21	Nolition of the ex x 3 bedroom fla scaping.' Ward : Type: of the site to an	kisting dwelling and erection of a tits together with car parking, Kenley Full planning permission outdoor nursery (use class D1),
Date Decision: Permission Gra Level: Ref. No. : Location : Proposal : Date Decision:	Variation of Condition 2 (plans) and Cond linked to planning application for the 'Der four / five storey building comprising of 9 refuse store, internal bike store and lands 16.08.21 anted Delegated Business Meeting 21/00960/FUL 10 Haydn Avenue Purley CR8 4AE Alterations including part change of use of including the erection of three temporary 20.08.21 anted	Nolition of the ex x 3 bedroom fla scaping.' Ward : Type: of the site to an	kisting dwelling and erection of a tits together with car parking, Kenley Full planning permission outdoor nursery (use class D1),

Location :	1 Roke Road	Type:	Discharge of Conditions
	Kenley		
	CR8 5NQ		
Proposal :	Discharge of Condition 3 (Privacy screens / cyc playspace) attached to planning permission 18 dwelling and erection of a two storey building of bedroom flats. Provision of associated parking	/05752/FU comprising	IL for Demolition of the existing 1x two bedroom and 1x three

Date Decision: 23.08.21

Not approved

Level:	Delegated Business Meeting		
Ref. No. :	21/03419/HSE	Ward :	Kenley
Location :	21 Roke Road	Type:	Householder Application
	Kenley		
	CR8 5NQ		
Proposal :	Lower ground/upper ground floor rear extensi conservatory) and alterations to the rear land rear platform.		• •
Date Decision:	19.08.21		

Permission Granted

Kenley CR8 5NG

Level:	Delegated Business Meeting		
Ref. No. :	21/03637/TRE	Ward :	Kenley
Location :	4 Pond Close	Type:	Consent for works to protected
	Kenley		trees
	CR8 5FG		
Proposal :	Ash tree (Fraximus excelsion). Most branche Located close to outbuilding in my garden an tree may fall imminently. Needs urgent action There are many other trees close to this Ash within 1meter so no need to replant.	d the neigh - fell/remo	bour's shed. I am concerned the ve tree.
Date Decision:	24.08.21		
Withdrawn app	blication		
Level:	Delegated Business Meeting		
Ref. No. :	21/03812/GPDO	Ward :	Kenley
Location :	2 Little Roke Avenue	Type:	Prior Appvl - Class A Larger

House Extns

- Proposal : Erection of a single storey rear extension projecting out 4.35 metres from the rear wall of the original house with a height to the eaves of 3 metres and a maximum overall height of 3.6 metres
- Date Decision: 25.08.21

Approved (prior approvals only)

Level: Delegated Business Meeting

Ref. No. :	21/02934/HSE	Ward :	Norbury Park
Location :	51 St Oswald's Road	Туре:	Householder Application
	Norbury		
	London		
Durana	SW16 3SA		i
Proposal :	Alterations, demolition of existing con extension.	nservatory and erect	tion of single-storey rear
Date Decision:	23.08.21		
Permission Gra	anted		
Level:	Delegated Business Meeting		
Ref. No. :	21/03032/HSE	Ward :	Norbury Park
Location :	48 Covington Way	Type:	Householder Application
	Norbury		
	London		
_	SW16 3SQ		, ., , ,
Proposal :	Demolition of the existing garage and porch	d erection of a two s	torey side extension with fron
Date Decision:	25.08.21		
Permission Gra	anted		
Level:	Delegated Business Meeting		
Ref. No. :	21/03132/LP	Ward :	Norbury Park
Location :	90 Christian Fields	Туре:	LDC (Proposed) Operations
	Norbury		edged
	London		
	SW16 3JX	22	
		22	

Proposal : Erection of hip to gable and rear dormer extension and installation of 3 rooflights in front roofslope

Date Decision: 23.08.21

Lawful Dev. Cert. Granted (proposed)

Level:	Delegated Business Meeting		
Ref. No. : Location :	21/03236/FUL O/S 1530 London Road Norbury London SW16 4EU	Ward : Type:	Norbury Park Full planning permission
Proposal :	Proposed installation of 1no. new BT Street Huplus the removal of associated BT kiosk(s).	ub, incorpo	rating 75" LCD advert screens
Date Decision:	26.08.21		
Permission Ret	fused		
Level:	Delegated Business Meeting		
Ref. No. : Location : Proposal :	21/03366/HSE 31 Crescent Way Norbury London SW16 3AL Demolition and erection of a single storey rear door in ground floor flank elevation.	Ward : Type: extension	Norbury Park Householder Application and construction of window and
Date Decision:	26.08.21		
Permission Gra	anted		
Level:	Delegated Business Meeting		
Ref. No. : Location : Proposal :	21/03407/LP 53 Briar Avenue Norbury London SW16 3AB Erection of gabled loft conversion with dormer front.	Ward : Type: in the rear	Norbury Park LDC (Proposed) Operations edged roof slope and roof lights in the
Date Decision:	25.08.21		

Lawful Dev. Cert. Granted (proposed)

Level:	Delegated Business Meeting		
	21/02/59/1 D	Manal .	Naukum Dauk
Ref. No. : Location :	21/03458/LP 21 Granville Gardens Norbury London	Ward : Type:	Norbury Park LDC (Proposed) Operations edged
Proposal :	SW16 3LN Erection of single storey rear extension, rear o slope	lormer and	I 3 no. rooflights to front roof
Date Decision:	20.08.21		
Certificate Ref	used (Lawful Dev. Cert.)		
Level:	Delegated Business Meeting		
Ref. No. : Location :	21/03594/CAT The Cottage 2 Copgate Path Norbury London	Ward : Type:	Norbury Park Works to Trees in a Conservation Area
Proposal :	SW16 3EA T1-T7 Firs: Fell		
Date Decision:	24.08.21		
No objection (tree works in Con Areas)		
Level:	Delegated Business Meeting		
Ref. No. : Location :	21/03679/GPDO 71 Briar Avenue Norbury London SW16 3AG	Ward : Type:	Norbury Park Prior Appvl - Class A Larger House Extns
Proposal :	Erection of a single storey rear extension projection of a single storey rear extension projection the eaves a	-	
Date Decision:	20.08.21		
(Approval) ref	used		
Level:	Delegated Business Meeting		

Ref. No. :	20/03623/FUL	Ward :	Norbury And Pollards Hill
Location :	82 Pollards Hill North Norbury London	Туре:	Full planning permission
	SW16 4NY		
Proposal :	Demolition and erection of 5 houses and a storage and landscaping	issociated car	parking, cycle parking, refuse
Date Decision:	25.08.21		
Permission Gr	anted		
Level:	Planning Committee - Minor Applications		
Ref. No. : Location :	20/06162/FUL 1112 London Road	Ward : Type:	Norbury And Pollards Hill Full planning permission
Loodion :	Norbury	1990.	
	London		
Dranagal	SW16 4DT	han and garag	us (Sui Constin) to MOT contro
Proposal :	Change of use from car showroom, works (B2 use)	nop and garag	
Date Decision:	20.08.21		
Permission Gr	anted		
Level:	Delegated Business Meeting		
Ref. No. :	21/02014/HSE	Ward :	Norbury And Pollards Hill
Location :	25 Newlands Road	Type:	Householder Application
	Norbury		
	London		
Proposal :	SW16 4SL Erection of two storey rear extension; cons	struction of dor	mer extension in rear roofslone
FTOPOSAL.	and installation of rooflight in the front roof		
Date Decision:	19.08.21		
Permission Re	fused		
Level:	Delegated Business Meeting		
Ref. No. :	21/03238/FUL	Ward :	Norbury And Pollards Hill

Decis	ions (Ward Order) since last Planning Cont	rol Meetin	g as at: 31st August 2021
Location :	O/S 1513 - 1515 London Road Norbury	Type:	Full planning permission
	London SW16 4AE		
Proposal :	Proposed installation of 1no. new BT Street H plus the removal of associated BT kiosk(s).	lub, incorpo	orating 75" LCD advert screens
Date Decision:	26.08.21		
Permission Re	efused		
Level:	Delegated Business Meeting		
Ref. No. : Location :	21/03240/FUL O/S 1432 -1434 London Road	Ward : Type:	Norbury And Pollards Hill Full planning permission
	Norbury London		
	SW16 4BZ		
Proposal :	Proposed installation of 1no. new BT Street H plus the removal of associated BT kiosk(s).	lub, incorpo	orating 75" LCD advert screens
Date Decision:	26.08.21		
Date Decision: Permission Re			
Permission Re	efused Delegated Business Meeting		
Permission Re	efused	Ward : Type:	Norbury And Pollards Hill Full planning permission
Permission Re	Pefused Delegated Business Meeting 21/03242/FUL O/S 1449 London Road Norbury		-
Permission Re	21/03242/FUL O/S 1449 London Road		-
Permission Re	Pelegated Business Meeting 21/03242/FUL O/S 1449 London Road Norbury London SW16 4AQ	Туре:	Full planning permission
Permission Re	Pfused Delegated Business Meeting 21/03242/FUL O/S 1449 London Road Norbury London	Туре:	Full planning permission
Permission Re	Proposed installation of 1no. new BT Street H	Туре:	Full planning permission
Permission Re Level: Ref. No. : Location : Proposal :	Pelegated Business Meeting 21/03242/FUL O/S 1449 London Road Norbury London SW16 4AQ Proposed installation of 1no. new BT Street H plus the removal of associated BT kiosk(s). 26.08.21	Туре:	Full planning permission
Permission Ref Level: Ref. No. : Location : Proposal : Date Decision:	Pelegated Business Meeting 21/03242/FUL O/S 1449 London Road Norbury London SW16 4AQ Proposed installation of 1no. new BT Street H plus the removal of associated BT kiosk(s). 26.08.21	Туре:	Full planning permission

Location :	O/S 1385 London Road	Type:	Full planning permission
Location :	Norbury	i ype.	Full planning permission
	London		
	SW16 4AN		
Proposal :	Proposed installation of 1no. new BT S plus the removal of associated BT kios		orating 75" LCD advert screens
Date Decision:	26.08.21		
Permission R	efused		
Level:	Delegated Business Meeting		
Ref. No. :	21/03954/LP	Ward :	Norbury And Pollards Hill
Location :	20 Kilmartin Avenue	Type:	LDC (Proposed) Operations
	Norbury	21	edged
	London		
	SW16 4RD		
Proposal :	Erection of single-storey rear/side/infill extension	extension followin	g demolition of existing rear/inf
Date Decision:	17.08.21		
	17.08.21 fused (Lawful Dev. Cert.)		
Certificate Re	fused (Lawful Dev. Cert.)	Ward :	Old Coulsdon
Certificate Re	fused (Lawful Dev. Cert.) Delegated Business Meeting 21/00052/FUL 85 Coulsdon Road Coulsdon	Ward : Type:	Old Coulsdon Full planning permission
Certificate Re Level: Ref. No. : Location :	fused (Lawful Dev. Cert.) Delegated Business Meeting 21/00052/FUL 85 Coulsdon Road Coulsdon CR5 2LD	Туре:	Full planning permission
Certificate Re Level: Ref. No. :	fused (Lawful Dev. Cert.) Delegated Business Meeting 21/00052/FUL 85 Coulsdon Road Coulsdon	Type: nd the erection of 6 ns, alterations to th	Full planning permission mews-style terraced cottages he existing vehicular access,
Certificate Re Level: Ref. No. : Location :	fused (Lawful Dev. Cert.) Delegated Business Meeting 21/00052/FUL 85 Coulsdon Road Coulsdon CR5 2LD Demolition of the existing bungalow ar "L" shaped building with private garden provision of 6 parking spaces and asso refuse facilities	Type: nd the erection of 6 ns, alterations to th	Full planning permission mews-style terraced cottages he existing vehicular access,
Certificate Re Level: Ref. No. : Location : Proposal :	fused (Lawful Dev. Cert.) Delegated Business Meeting 21/00052/FUL 85 Coulsdon Road Coulsdon CR5 2LD Demolition of the existing bungalow ar "L" shaped building with private garder provision of 6 parking spaces and asso refuse facilities 17.08.21	Type: nd the erection of 6 ns, alterations to th	Full planning permission mews-style terraced cottages he existing vehicular access,
Certificate Re Level: Ref. No. : Location : Proposal : Date Decision:	fused (Lawful Dev. Cert.) Delegated Business Meeting 21/00052/FUL 85 Coulsdon Road Coulsdon CR5 2LD Demolition of the existing bungalow ar "L" shaped building with private garder provision of 6 parking spaces and asso refuse facilities 17.08.21	Type: nd the erection of 6 ns, alterations to th	Full planning permission mews-style terraced cottages he existing vehicular access,

Decis	ions (Ward Order) since last Planning Contr	ol Meetin	g as at: 31st August 2021
Location :	39 Byron Avenue Coulsdon CR5 2JS	Туре:	Householder Application
Proposal :	Alterations, erection of a single storey ground	floor wrap	around rear and side extension
Date Decision:	17.08.21		
Permission Gr	anted		
Level:	Delegated Business Meeting		
Ref. No. : Location :	21/02592/HSE 25 Canon's Hill Coulsdon CR5 1HB	Ward : Type:	Old Coulsdon Householder Application
Proposal :	Alterations, erection of an addtional storey and	l two store	y rear extension
Date Decision:	18.08.21		
Permission Gr	anted		
Level:	Delegated Business Meeting		
Ref. No. : Location :	21/03532/FUL 258 Coulsdon Road Coulsdon CR5 1EA	Ward : Type:	Old Coulsdon Full planning permission
Proposal :	Retention of raised deck for seating to the from	it of the rel	tail shop
Date Decision:	23.08.21		
Permission Gr	anted		
Level:	Delegated Business Meeting		
Ref. No. : Location :	21/02224/LP 23 Grimwade Avenue Croydon CR0 5DJ	Ward : Type:	Park Hill And Whitgift LDC (Proposed) Operations edged
Proposal :	Ereection of loft conversion with rear dormer a	nd front ro	oof lights.
Date Decision:	25.08.21		
Lawful Dev. Ce	ert. Granted (proposed)		
	28		

Page 102

Level:	Delegated Business Meeting		
Ref. No. :	21/02371/DISC	Ward :	Park Hill And Whitgift
Location :	Development Site Former Site Of	Type:	Discharge of Conditions
	49 Selborne Road		
	Croydon		
	CR0 5JQ		
Proposal :	Discharge of conditions 4, 5 and 6 attached t	o Planning l	Permission 20/01954/FUL for
	Demolition of existing house, garage and out	-	
	building comprising 9 apartments, and provis	ion of assoc	ciated off-street parking, and
	associated refuse storage and cycle storage,	and associ	ated landscaping.
Date Decision:	23.08.21		
Approved			
Level:	Delegated Business Meeting		
Ref. No. :	21/03073/HSE	Ward :	Park Hill And Whitgift
Location :	23 Grimwade Avenue	Type:	Householder Application
Looddon .	Croydon	1990.	
	CR0 5DJ		
Proposal :	Erection of a single storey rear extension		
Date Decision:	17.08.21		
Permission Gra	anted		
Level:			
Level.	Delegated Business Meeting		
Ref. No. :	21/03184/LP	Ward :	Dark Hill And Whitnift
Location :	15 Paul Gardens	Type:	Park Hill And Whitgift LDC (Proposed) Operations
Location :	Croydon	Type.	edged
	CR0 5QL		
Proposal :	Conversion of garage into a habitable room a	and alteratio	ns
Date Decision:	20.08.21		
Lawful Dev. Ce	ert. Granted (proposed)		
Level:	Delegated Business Meeting		
Ref. No. :	21/03433/LP	Ward :	Park Hill And Whitgift
Location :	5A Stanhope Road	Type:	LDC (Proposed) Operations
	Croydon		edged
	CR0 5NS		-

Page 103

Date Decision: 25.08.21

Lawful Dev. Cert. Granted (proposed)

Level: Delegated Business Meeting

Ref. No. :	21/00216/FUL	Ward :	Purley Oaks And Riddlesdown
Location :	96 - 98 Braemar Avenue South Croydon CR2 0QB	Type:	Full planning permission
Proposal :	Demolition of existing single storey office, stor part three storey building including accommod flats and replacement community hall, alteration associated parking, cycle and refuse	ation within	n the roof comprising of 6 no.

Date Decision: 18.08.21

Permission Refused

Level:	Delegated Business Meeting		
Ref. No. :	21/03313/LP	Ward :	Purley Oaks And Riddlesdown
Location :	132 Brancaster Lane Purley CR8 1HH	Туре:	LDC (Proposed) Operations edged
Proposal :	Alterations, erection of a double hip-to-gable r dormers	oof extens	ion and erection of two side
Date Decision:	17.08.21		
Lawful Dev. C	ert. Granted (proposed)		
Level:	Delegated Business Meeting		
Ref. No. :	21/03604/GPDO	Ward :	Purley Oaks And Riddlesdown

Decisions (Ward Order) since last Planning Control Meeting as at: 31st August 2021 Location : Prior Appvl - Class M A1/A2 to Midway House Type: 564 Brighton Road dwelling South Croydon CR2 6AW Notification for prior approval under the GPDO 2015 for the change of use under Class M Proposal : from financial and professional services (Class E, formerly Class A2) to residential (Class C3) to create a 1-bedroom flat. Date Decision: 24.08.21 Withdrawn application Level: **Delegated Business Meeting** 21/04168/NMA Ref. No. : **Purley Oaks And** Ward : Riddlesdown Location : 33 Derwent Drive Non-material amendment Type: Purley **CR8 1ER** Proposal : Non-material amendment (single storey front extension/roof alterations/extensions) linked to planning application (ref. 20/01068/HSE) for the Construction of a two storey side extension and single storey rear extension. Date Decision: 17.08.21 Not approved Level: **Delegated Business Meeting** Ref. No. : 20/02913/FUL Ward : **Purley And Woodcote** Location : Full planning permission 61 Selcroft Road Type: Purley **CR8 1AL** Proposal : Construction of a two-storey building with roof accommodation and basement excavation comprising 7 self-contained flats, private/communal space; refuse and cycle storage; boundary treatment; car parking and hard and soft landscaping. Date Decision: 26.08.21 **Permission Refused** Level: Delegated Business Meeting

Decisions (Ward Order) since last Planning Control Meeting as at: 31st August 2021 21/00785/DISC Ref. No. : Ward : **Purley And Woodcote** Location : 67 Higher Drive **Discharge of Conditions** Type: Purley CR8 2HR Proposal : Discharge of Condition 5 (Land Contamination) attached to permission 20/01484/FUL for the demolition of existing building and erection of a four storey block of flats (including roofspace accommodation) and associated car parking, cycle parking, bin storage and landscaping. The proposed development comprises 17 residential apartments and 13 car parking spaces at 67 Higher Drive Purley CR8 2HR Date Decision: 25.08.21

Approved

Level:	Delegated Business Meeting		
Ref. No. : Location :	21/01485/FUL 15A Russell Hill Purley CR8 2JB	Ward : Type:	Purley And Woodcote Full planning permission
Proposal :	Demolition of existing single storey detached of including demolition of detached garage and e building (including lower ground levels and ac self-contained flats; private/communal amenity landscaping; boundary treatment; reinstateme to provide forecourt parking; cycle and refuse including raising to the front.	erection of commodat y and play ent of existi	a part two; part three storey tion in the roof level) comprising 8 space; hard and soft ing crossover and new crossover

Date Decision: 20.08.21

Permission Refused

Level:	Delegated Business Meeting		
Ref. No. :	21/01496/DISC	Ward :	Purley And Woodcote
Location :	104 Hartley Down	Type:	Discharge of Conditions
	Purley		
	CR8 4EB		
Proposal :	Discharge of conditions 2 (external facing ma (construction logistics plan), 13 (tree protection 19/00126/FUL for the erection of two storey of access off Coulsdon Road and parking area	on plan) atta detached dv	ached to planning permission vellinghouse with new vehicular
Date Decision:	16.08.21		
Approved			

Approved

Decis	ions (Ward Order) since last Planning Conti	rol Meetin	g as at: 31st August 2021
Level:	Delegated Business Meeting		
Ref. No. :	21/01970/HSE	Mord .	Durlay, And Weedeete
Location :	168 Godstone Road	Ward : Type:	Purley And Woodcote Householder Application
20000000	Purley	.) p o .	reaction of a production
	CR8 2DF		
Proposal :	Alterations, erection of a single storey rear ext	tension	
Date Decision:	24.08.21		
Permission Gr	anted		
Level:	Delegated Business Meeting		
Ref. No. :	21/02745/DISC	Ward :	Purley And Woodcote
Location :	Pheda House 21A Green Lane	Type:	Discharge of Conditions
	Purley		
	CR8 3PP		
Droposal :	Discharge of condition 9 Carbon Disvide Em	ingiona att	asked to application
Proposal :	Discharge of condition 8 - Carbon Dioxide Em 18/01007/CONR to vary condition 1 (approved		••
	demolition of existing dwelling: erection of two	•	,
	space, comprising 6 two bedroom and 2 three		
	access and provision of associated parking, re	efuse store	and bike store
Date Decision:	17.08.21		
Date Decision.	17.00.21		
Approved			
Level:	Delegated Business Meeting		
Ref. No. :	21/02977/DISC	Ward :	Purley And Woodcote
Location :	35 Manor Way	Type:	Discharge of Conditions
	Purley CR8 3BL		
	CR0 3BL		
Proposal :	Discharge of condition 8 (CO2 emissions) atta	ached to pe	ermssion 17/00011/FUL dated
	03.03.17 for the erection of three bedroom de		
	formation of vehicular access and provision of	associate	d parking.
Date Decision:	25.08.21		
Approved			
Level:	Delegated Business Meeting		
Ref. No. :	21/03136/HSE	Ward :	Purley And Woodcote
	33		-

Decis	ions (Ward Order) since last Planning Cont	rol Meetin	g as at: 31st August 2021
Location :	5A Cliff End Purley	Туре:	Householder Application
Dronocol :	CR8 1BP	orty with a	any holoopy at first floor lovel
Proposal :	Erection of a staircase to the rear of the prope	riy wili a i	lew balcony at list hoor level.
Date Decision:	27.08.21		
Permission Gr	anted		
Level:	Delegated Business Meeting		
Ref. No. : Location :	21/03167/FUL R/O 38 Russell Hill Purley CR8 2JA	Ward : Type:	Purley And Woodcote Full planning permission
Proposal :	Erection of a pair of two storey semi-detached refuse and formation of vehicular access and		
Date Decision:	16.08.21		
Permission Gr	anted		
Level:	Delegated Business Meeting		
	Delegated Dusiness Meeting		
Ref. No. : Location :	21/03463/DISC 81 Higher Drive Purley CR8 2HN	Ward : Type:	Purley And Woodcote Discharge of Conditions
Ref. No. :	21/03463/DISC 81 Higher Drive Purley	Type: materials, dscaping/n ng permiss posed plan ng applicati of a three st	Discharge of Conditions (c) specification of garden nanagement plan) and 10 sion 19/01690/CONR for s namely in relation to unit mix, on 18/03241/FUL for the torey building to provide 9
Ref. No. : Location :	21/03463/DISC 81 Higher Drive Purley CR8 2HN Discharge of conditions 2 ((b) hard landscape furniture), 3 (various matters), 4 (hard/soft lan (carbon dioxide emissions) attached to planni Variation of condition 1 (alterations to the prop building footprint and design) linked to plannir demolition of the existing dwelling. Erection of residential units. Formation of vehicular acce	Type: materials, dscaping/n ng permiss posed plan ng applicati of a three st	Discharge of Conditions (c) specification of garden nanagement plan) and 10 sion 19/01690/CONR for s namely in relation to unit mix, on 18/03241/FUL for the torey building to provide 9
Ref. No. : Location : Proposal :	21/03463/DISC 81 Higher Drive Purley CR8 2HN Discharge of conditions 2 ((b) hard landscape furniture), 3 (various matters), 4 (hard/soft lan (carbon dioxide emissions) attached to planni Variation of condition 1 (alterations to the prop building footprint and design) linked to plannir demolition of the existing dwelling. Erection of residential units. Formation of vehicular acce cycle storage and refuse store	Type: materials, dscaping/n ng permiss posed plan ng applicati of a three st	Discharge of Conditions (c) specification of garden nanagement plan) and 10 sion 19/01690/CONR for s namely in relation to unit mix, on 18/03241/FUL for the torey building to provide 9
Ref. No. : Location : Proposal : Date Decision:	21/03463/DISC 81 Higher Drive Purley CR8 2HN Discharge of conditions 2 ((b) hard landscape furniture), 3 (various matters), 4 (hard/soft lan (carbon dioxide emissions) attached to planni Variation of condition 1 (alterations to the prop building footprint and design) linked to plannir demolition of the existing dwelling. Erection of residential units. Formation of vehicular acce cycle storage and refuse store	Type: materials, dscaping/n ng permiss posed plan ng applicati of a three st	Discharge of Conditions (c) specification of garden nanagement plan) and 10 sion 19/01690/CONR for s namely in relation to unit mix, on 18/03241/FUL for the torey building to provide 9

Decis	ions (Ward Order) since last Planning Contr	ol Meetin	g as at: 31st August 2021
Location :	71A Stoats Nest Road Coulsdon	Туре:	Full planning permission
Proposal :	CR5 2JJ Erection of rear roof extension and two roofligh	nts within f	ront roofslope
Date Decision:	18.08.21		
Permission Gr	anted		
Level:	Delegated Business Meeting		
Ref. No. : Location :	21/03633/CONR 49 Pampisford Road Purley CR8 2NJ	Ward : Type:	Purley And Woodcote Removal of Condition
Proposal :	Variation to Conditions 1 (Approved Drawings) permission 19/04223/CONR granted for the er extensions, alterations to existing porch to wid roof space into habitable accommodation and and side elevations.	ection of s en and ch	single/two storey side and rear ange the roof, conversion of the
Date Decision:	26.08.21		
Permission Gr	anted		
Level:	Delegated Business Meeting		
Ref. No. : Location :	21/04077/NMA 191 Brighton Road Purley CR8 4HF	Ward : Type:	Purley And Woodcote Non-material amendment
Proposal :	Non-material amendment to planning permissi single/two storey front/side extension for a gra		
Date Decision:	16.08.21		
Approved			
Level:	Delegated Business Meeting		
Ref. No. : Location :	21/02531/HSE 1 Stanley Gardens South Croydon CR2 9AH	Ward : Type:	Sanderstead Householder Application

Proposal : Erection of two storey side/rear extension and single storey side/rear extension; increase in main roof ridge height with crown roof and loft conversion to include rear dormer and insertion of 4 no. rooflights in the roof slope.

Date Decision: 20.08.21

Permission Refused

Level:	Delegated Business Meeting		
Ref. No. :	21/03446/HSE	Ward :	Sanderstead
Location :	65 Upper Selsdon Road	Type:	Householder Application
	South Croydon		
	CR2 8DJ		
Proposal :	Erection of an outbuilding in the rear garden a	nd alteratio	ons
Date Decision:	20.08.21		
Date Decision.	20.00.21		
Permission Gr	anted		
Level:	Delegated Business Meeting		
Ref. No. :	21/03559/TRE	Ward :	Sanderstead
Location :	1 Wettern Close	Type:	Consent for works to protected
	South Croydon		trees
Proposal :	CR2 0NT Lime (T4) - pollard to previous pollard points.		
FTOPOSal .	Sycamore (T5) - 1.5 Metre Crown Reduction u	n to a 25m	um max cut size
	(TPO 5, 1977)	p to a 2011	
Date Decision:	24.08.21		
Consent Grant	ed (Tree App.)		
Consent Oran			
Level:	Delegated Business Meeting		
Ref. No. :	21/03348/HSE	Ward :	Selsdon And Addington
		_	Village
Location :	77 Littleheath Road	Туре:	Householder Application
	South Croydon CR2 7SJ		
Proposal :	Alterations, erections of a single storey rear an	nd side ext	ension conversion of existing
	garage to habitable space.		
Date Decision:	19.08.21		

Permission Granted

Level:	Delegated Business Meeting		
Ref. No. :	21/03688/LP	Ward :	Selsdon And Addington Village
Location :	4 Ingham Road South Croydon CR2 8LT	Туре:	LDC (Proposed) Operations edged
Proposal :	CR2 of I Certificate of Lawfulness (Proposed) for loft co front roof lights to front roof slope.	onversion i	ncluding a rear dormer and 3x
Date Decision:	16.08.21		
Lawful Dev. Ce	ert. Granted (proposed)		
Level:	Delegated Business Meeting		
Ref. No. :	20/05761/FUL	Ward :	Selsdon Vale And Forestdale
Location :	226 Addington Road South Croydon CR2 8LD	Туре:	Full planning permission
Proposal :	Alterations, erection of extension to rear of the dwelling with private amenity courtyard, rear b additional refuse and cycle provision at ground	alcony am	•
Date Decision:	18.08.21		
Permission Re	fused		
Level:	Planning Committee - Minor Applications		
Ref. No. :	20/02593/DISC	Ward :	Selhurst
Location :	Park Point 17B Henderson Road Croydon CR0 2QG	Туре:	Discharge of Conditions
Proposal :	Detail pursuant to Condition 11 (Capping Layer permission ref 16/06470/FUL granted for Den single/two/three storey building comprising 1 t bedroom flats: alterations to vehicular access parking, cycle storage and bin stores,	nolition of e	existing buildings: Erection of bom, 2 two bedroom and 6 one

Date Decision: 23.08.21

Not approved

Level:	Delegated Business Meeting		
Ref. No. : Location :	21/02920/FUL 47 Selhurst Road South Norwood	Ward : Type:	Selhurst Full planning permission
Proposal :	London SE25 5QA Alterations, conversion of a maisonette pr crossover for associated off-street parking storage, and provision of associated ame	, provision of a	
Date Decision:	19.08.21		
Permission Re	fused		
Level:	Delegated Business Meeting		
Ref. No. :	21/03312/HSE	Ward :	Shirley North
Location :	3 Woodland Way Croydon CR0 7UB	Туре:	Householder Application
Proposal :	Alterations, erection of hip to gable extension, erection of two-storey front ext roofslope.	-	-
Date Decision:	17.08.21		
Permission Re	fused		
Level:	Delegated Business Meeting		
Def Ne i	21/03367/FUL	Mond.	Chivley, Newth
Ref. No. : Location :	Croydon Golf Centre 175 Long Lane Croydon	Ward : Type:	Shirley North Full planning permission
Proposal :	CR0 7TE Erection of external staircase for additional landscaping.	al access, path	way, lighting bollards and soft
Date Decision:	25.08.21		
Permission Gr	anted		

Decis	ions (Ward Order) since last Planning Contr	ol Meetin	g as at: 31st August 2021
Level:	Delegated Business Meeting		
Ref. No. : Location :	21/03552/HSE 12 Woodland Way Croydon CR0 7UB	Ward : Type:	Shirley North Householder Application
Proposal :	Erection of single-storey side/rear extension a (following demolition of existing outbuilding in		-
Date Decision:	23.08.21		
Permission Re	fused		
Level:	Delegated Business Meeting		
Ref. No. : Location :	21/03308/HSE 14 South Way Croydon CR0 8RP	Ward : Type:	Shirley South Householder Application
Proposal :	Erection of single storey side and rear extensi garage and rear extension	on followin	g demolition of the existing
Date Decision:	16.08.21		
Permission Gr	anted		
Level:	Delegated Business Meeting		
Ref. No. : Location : Proposal :	21/03549/TRE 1 Marlowe Lodge 326 Wickham Road Croydon CR0 8BH T799 - Box Elder: Crown Reduce by 1.5 metre	Ward : Type:	Shirley South Consent for works to protected trees
FTOPOSAL.	(TPO 23, 1990)	e up to a m	
Date Decision:	24.08.21		
Consent Grant	red (Tree App.)		
Level:	Delegated Business Meeting		
Ref. No. :	21/03557/LP	Ward :	Shirley South

Decis	ions (Ward Order) since last Planning Contr	ol Meetin	g as at: 31st August 2021
Location :	35 Shirley Hills Road Croydon CR0 5HQ	Type:	LDC (Proposed) Operations edged
Proposal :	Erection of single-storey side and rear extensi detached outbuildings for purposes incidental		•
Date Decision:	27.08.21		
Certificate Ref	used (Lawful Dev. Cert.)		
Level:	Delegated Business Meeting		
Ref. No. : Location :	21/03562/HSE 23 Bushey Road Croydon CR0 8EW	Ward: Type:	Shirley South Householder Application
Proposal :	Erection of a single-storey rear extension, first rear roof dormer window.	-floor side	extension, loft conversion and
Date Decision:	26.08.21		
Permission Gr	anted		
Permission Gr	anted Delegated Business Meeting		
		Ward : Type:	South Croydon Removal of Condition
Level: Ref. No. :	Delegated Business Meeting 21/01352/CONR Wandle Apartments 19 Bartlett Street South Croydon	Type: 2 (parking ;; Construct	Removal of Condition spaces) linked to planning tion of third floor to provide 7
Level: Ref. No. : Location :	Delegated Business Meeting 21/01352/CONR Wandle Apartments 19 Bartlett Street South Croydon CR2 6TB Variation of Condition 1 (plans) and condition 2 application 18/01587/CONR for the alterations one bedroom and 2 two bedroom flats; alterations doors at first and second floor levels	Type: 2 (parking ;; Construct	Removal of Condition spaces) linked to planning tion of third floor to provide 7
Level: Ref. No. : Location : Proposal :	Delegated Business Meeting 21/01352/CONR Wandle Apartments 19 Bartlett Street South Croydon CR2 6TB Variation of Condition 1 (plans) and condition 2 application 18/01587/CONR for the alterations one bedroom and 2 two bedroom flats; alterations one bedroom and 2 two bedroom flats alterations doors at first and second floor levels 26.08.21	Type: 2 (parking ;; Construct	Removal of Condition spaces) linked to planning tion of third floor to provide 7
Level: Ref. No. : Location : Proposal : Date Decision:	Delegated Business Meeting 21/01352/CONR Wandle Apartments 19 Bartlett Street South Croydon CR2 6TB Variation of Condition 1 (plans) and condition 2 application 18/01587/CONR for the alterations one bedroom and 2 two bedroom flats; alterations one bedroom and 2 two bedroom flats alterations doors at first and second floor levels 26.08.21	Type: 2 (parking ;; Construct	Removal of Condition spaces) linked to planning tion of third floor to provide 7

- Location : St Peter's Churchyard Type: Full planning permission St Peter's Road Croydon
- Proposal : The installation of 3No. antennas to be mounted within the tower behind replacement Glass Reinforced Plastic (GRP) louvres, the installation of 1 No. GPS node to be located behind the parapet on the south east corner of the tower and 1 No. electrical meter cabinet located within the bin store area adjacent to Heathfield Road and ancillary development thereto.
- Date Decision: 25.08.21

Permission Granted

Level:	Delegated Business Meeting			
Ref. No. :	21/02380/FUL	Ward :	South Croydon	
Location :	45 - 51 Brighton Road South Croydon CR2 6ED	Туре:	Full planning permission	
Proposal :	Replacement of existing shopfront with a new s doors, erection of enclosure to rear containing with amendments to existing car park layout.	-	-	
Date Decision:	18.08.21			
Permission Gra	anted			
Level:	Delegated Business Meeting			
Ref. No. :	21/02381/ADV	Ward :	South Croydon	
Location :	45 - 51 Brighton Road South Croydon CR2 6ED	Туре:	South Croydon Consent to display advertisements	
Proposal :	Installation of 2X internally illuminated hanging signs, 1X internally illuminated totem sign at car park entrance, Fascia signs along the front of the building to be internally illuminated and various non illuminated signs within the shop windows. Re painting of the shop front to Dark Earth (RAL 8019) colour.			
Date Decision:	18.08.21			
Consent Grante	ed (Advertisement)			
Level:	Delegated Business Meeting			

Decis	ions (Ward Order) since last Planning Cont	rol Meetin	g as at: 31st August 2021
Ref. No. : Location :	21/02738/HSE 14 Croham Park Avenue South Croydon CR2 7HH	Ward : Type:	South Croydon Householder Application
Proposal :	Erection of a Garden Outbuilding		
Date Decision:	25.08.21		
Permission Gr	anted		
Level:	Delegated Business Meeting		
Ref. No. :	21/02845/FUL	Ward :	South Croydon
Location :	13 Blenheim Park Road South Croydon CR2 6BG	Type:	Full planning permission
Proposal :	Erection of single-storey rear extension, base conversion of dwelling into 1x one-bedroom, ² and associated landscaping.		
Date Decision:	23.08.21		
Permission Re	fused		
Level:	Delegated Business Meeting		
Ref. No. : Location :	21/03461/CAT 64 Croham Manor Road	Ward : Type:	South Croydon Works to Trees in a
Location .	South Croydon	турс.	Conservation Area
	CR2 7BF		
Proposal :	T1 and T2 Fir tree - Trim back to boundary or	as necess	ary to install new fence.
Date Decision:	24.08.21		
No objection (t	ree works in Con Areas)		
Level:	Delegated Business Meeting		
Ref. No. :	21/03543/DISC	Ward :	South Croydon
Location :	8 Croham Valley Road	Type:	Discharge of Conditions
	South Croydon CR2 7NA		
Proposal :	Discharge of Condition 6 (Detailed design) of (Demolition of existing dwelling and erection of residential units, with associated landscaped	of a three s areas inclu	torey building to provide 9
	vehicular access, parking, cycle and refuse st	orage)	

Approved

Level:	Delegated Rusiness Meeting		
Level.	Delegated Business Meeting		
Ref. No. :	21/03544/DISC	Ward :	South Croydon
Location :	8 Croham Valley Road	Type:	Discharge of Conditions
	South Croydon		Ū
	CR2 7NA		
Proposal :	Discharge of Condition 3 (Construction	•	c ,
	planning permission 20/02218/FUL (De		0 0
	three storey building to provide 9 reside including children's playspace, vehicula		•
		i doocos, panting	
Date Decision:	27.08.21		
Approved			
Level:	Delegated Business Meeting		
Ref. No. :	21/03545/DISC	Ward :	South Croydon
Location :	8 Croham Valley Road	Туре:	Discharge of Conditions
	South Croydon		
Proposal ·	CR2 7NA	decening) of plan	pping pormission 20/02218/EU
Proposal :	Discharge of Condition 7(a) and (b) (lar (Demolition of existing dwelling and ere		
	residential units, with associated landso		
	vehicular access, parking, cycle and ref	=	anig ennaren e plajepace,
Date Decision:	26.08.21		
Approved			
Level:	Delegated Business Meeting		
	Delegated Dusiness Meeting		
Ref. No. :	21/00496/LP	Ward :	South Norwood
Location :	16 Lawrence Road	Type:	LDC (Proposed) Operations
	South Norwood		edged
	London		
	SE25 5AA		
Proposal :	Erection of outbuilding to HMO providin	g ancillary lounge	e/gym and storage space
Date Decision:	25.08.21		
Certificate Ref	used (Lawful Dev. Cert.)		
Level:	Delegated Business Meeting		
	43		

Ref. No. : Location :	21/00497/LP 18 Lawrence Road South Norwood London SE25 5AA	Ward: Type:	South Norwood LDC (Proposed) Operations edged
Proposal :	Erection of rear outbuilding to HMO providing	ancillary lo	ounge/gym and storage space.
Date Decision:	25.08.21		
Certificate Ref	used (Lawful Dev. Cert.)		
Level:	Delegated Business Meeting		
Ref. No. : Location :	21/02655/ADV Various Sites In Clifton Road South Norwood London SE25 6NJ	Ward : Type:	South Norwood Consent to display advertisements
Proposal :	Display of 3 lamppost banner sites along Clifto Road to the north and Selhurst Road to the so		-
Date Decision:	27.08.21		
Consent Grant	ed (Advertisement)		
Level:	Delegated Business Meeting		
Ref. No. : Location :	21/02565/HSE 184 Parchmore Road Thornton Heath CR7 8HA	Ward : Type:	Thornton Heath Householder Application
Proposal :	Retrospective application for erection of first-fl	oor rear ex	ktension.
Date Decision:	23.08.21		
Permission Re	fused		
Level:	Delegated Business Meeting		
Ref. No. :	21/02649/ADV	Ward :	Thornton Heath

Decisions (Ward Order) since last Planning Control Meeting as at: 31st August 2021 Location : Various Sites In Whitehorse Lane Type: Consent to display advertisements South Norwood London **SE25 6UR** Display of 10 lamppost banner sites along Whitehorse Lane between junction B266 Proposal : Thornton Heath High Street to the south and S Norwood Hill to the North in the London Borough of Croydon. Date Decision: 20.08.21 **Consent Granted (Advertisement)** Level: **Delegated Business Meeting** Ref. No. : 21/02650/ADV Ward : **Thornton Heath** Location : Various Sites In High Street Consent to display Type: Thornton Heath advertisements **CR7 8RU** Proposal : Display of 5 lamppost banner sites along B266 Thornton High Street between junction Whitehorse Lane to the south and The Drive to the north in the London Borough of Croydon. 27.08.21 Date Decision: **Consent Granted (Advertisement)** Level: **Delegated Business Meeting** Ref. No. : 21/02653/ADV Ward : **Thornton Heath** Location : Various Sites In Park Road Type: Consent to display South Norwood advertisements London **SE25 6LA** Proposal : Display of 5 lamppost banners along Park Road between Whitehorse Road to the north and Holmesdale Road to the south in the London Borough of Croydon. Date Decision: 27.08.21 **Consent Granted (Advertisement)** Level: **Delegated Business Meeting** Ref. No. : 21/03171/LP Ward : **Thornton Heath**

Decis	ions (Ward Order) since last Planning Contr	ol Meetin	g as at: 31st August 2021
Location :	8 Wharncliffe Gardens South Norwood London SE25 6DQ	Туре:	LDC (Proposed) Operations edged
Proposal :	Loft conversion, with dormer in the rear roof sl	ope and ro	ooflights in the front roof slope
Date Decision:	20.08.21		
Lawful Dev. Ce	ert. Granted (proposed)		
Level:	Delegated Business Meeting		
Ref. No. : Location :	21/03289/FUL Flat 1, 24 Sandfield Road Thornton Heath CR7 8AU	Ward : Type:	Thornton Heath Full planning permission
Proposal :	Change of use of ground floor flat from 3 bedr occupants (C4).	oom flat (C	3) to 3 bedroom HMO for 5
Date Decision:	17.08.21		
Permission Re	fused		
Level:	Delegated Business Meeting		
Ref. No. : Location :	21/03290/FUL Flat 2, 24 Sandfield Road Thornton Heath CR7 8AU	Ward : Type:	Thornton Heath Full planning permission
Proposal :	Change of use of first and second floor flat fro for 4 occupants (C4).	m 2 bedroo	om flat (C3) to 2 bedroom HMO
Date Decision:	17.08.21		
Permission Re	fused		
Level:	Delegated Business Meeting		
Ref. No. : Location : Proposal :	21/03322/HSE 40 Heath Road Thornton Heath CR7 8NE Rear roof extensions including an increase in alterations	Ward : Type: the ridge h	Thornton Heath Householder Application eight by 150mm, with associated
Date Decision:	16.08.21		
Permission Re	fused		

Decis	ions (Ward Order) since last Planning Conti	rol Meeting	g as at: 31st August 2021
Level:	Delegated Business Meeting		
Ref. No. : Location :	21/03361/LP 40 Heath Road Thornton Heath	Ward : Type:	Thornton Heath LDC (Proposed) Operations edged
Proposal :	CR7 8NE Lawful development application for ground flo	or rear exte	ensions to the house
Date Decision:	18.08.21		
Lawful Dev. Ce	ert. Granted (proposed)		
Level:	Delegated Business Meeting		
Ref. No. : Location :	21/03547/FUL 38 Woodville Road Thornton Heath CR7 8LG	Ward : Type:	Thornton Heath Full planning permission
Proposal :	Conversion of existing dwelling to HMO for 5 of	occupants	
Date Decision:	27.08.21		
Permission Re	fused		
Level:	Delegated Business Meeting		
Ref. No. : Location :	21/01135/ADV Land Fronting Colonnades 619 Purley Way Croydon CR0 4RQ	Ward : Type:	Waddon Consent to display advertisements
Proposal :	Installation of 10 metre high internally illumina	ted freesta	nding 'bucket pole' sign
Date Decision:	27.08.21		
Consent Grant	ed (Advertisement)		
Level:	Delegated Business Meeting		
Ref. No. : Location :	21/03303/HSE 24 Bourne Street Croydon CR0 1XL	Ward : Type:	Waddon Householder Application
Proposal :	Proposed ground and first floor rear extension	is to the ho	use
Date Decision:	17.08.21		
Permission Gra	anted		
Level:	Delegated Business Meeting		
	47		

Page 121

Ref. No. : Location :	21/03689/DISC Garage Site To The Read Of 126-130 Coldbarbour Road, Croydon, CR0.4DW	Ward: Type:	Waddon Discharge of Conditions
Proposal :	Coldharbour Road, Croydon, CR0 4DW Discharge of Conditions 11 and 12 attached to Planning Permission 20/03260/CONR for Variation of Conditions 1, 2, 5, 6, 7, 13, 10, 17, 18 attached to Planning Permission 16/06273/FUL for Demolition of garages and erection of a two-storey building comprising 4 one bedroom and 4 two bedroom flats together with landscaping and other associated works.		
Date Decision:	23.08.21		
Part Approved	I / Part Not Approved		
Level:	Delegated Business Meeting		
Ref. No. : Location :	21/03903/DISC Makro Peterwood Way Croydon CR0 4UQ	Ward : Type:	Waddon Discharge of Conditions
Proposal :	Details pursuant to Condtion 4 (Archaeological Watching Brief Written Scheme of Investigation prepared by RPS version 2) of planning permission 20/00420/ful granted for External alterations to the existing warehouse and reconfiguration of the parking area to facilitate the change of use of the building from Cash & Carry (sui generis) to a Storage & Distribution warehouse (B8)		
Date Decision:	16.08.21		
Part Approved	/ Part Not Approved		
Level:	Delegated Business Meeting		
Ref. No. : Location :	21/03961/PDO Pets At Home 413 Purley Way Croydon CR0 4NX	Ward : Type:	Waddon Observations on permitted development
Proposal :	Installation of 2 no. microcell antennas together with a small GPS module as part of a small cell system on the fascia of the building with deployment of 2 no. small equipment cabinets.		
Date Decision:	26.08.21		
No Objection			
Level:	Delegated Business Meeting		

ef. No. : cation : oposal :	21/03300/HSE 616 Davidson Road Croydon CR0 6DJ Erection of a single storey rear extension	Ward : Type:	Woodside Householder Application
ate Decision:	17.08.21		
ermission Gr	anted		
vel:	Delegated Business Meeting		
ef. No. : cation :	21/03350/LP 652 Davidson Road Croydon CR0 6DJ	Ward : Type:	Woodside LDC (Proposed) Operations edged
oposal : Erection of front porch infill and installation of a lightwell in rear flat roof section.			
ate Decision: 20.08.21			
wful Dev. Ce	ert. Granted (proposed)		
vel:	Delegated Business Meeting		
ef. No. : cation :	21/03605/NMA Eldon Court Eldon Park South Norwood London SE25 4JG	Ward : Type:	Woodside Non-material amendment
oposal :	Non-Material Amendment to Planning Permission 18/06049/FUL for Demolition of existing building and erection of a 5-storey building comprising 15 residential flats (6 x one bed, 8 x two bed and 1 x three bed) together with the provision of one disabled parking space, secure cycle parking, refuse storage, private and communal amenity space, associated landscaping and infrastructure works.		
ate Decision:	19.08.21		
ot approved			
vel:	Delegated Business Meeting		
ef. No. : cation :	21/03691/LP 77 Cobden Road South Norwood London SE25 5NU	Ward : Type:	Woodside LDC (Proposed) Operations edged
cation :	South Norwood London	Туре	9:

- Proposal : Erection of proposed rear dormers with 2x roof lights to the front elevation and loft conversion
- Date Decision: 17.08.21

Lawful Dev. Cert. Granted (proposed)

Level: Delegated Business Meeting

Ref. No. : Location :	21/00533/FUL 88 Canterbury Road Croydon CR0 3HA	Ward : Type:	West Thornton Full planning permission	
Proposal :	Alterations, conversion of single-dwelling to fo	rm 1x 3b fl	at and 1x 2b flat.	
Date Decision:	25.08.21			
Permission Gr	anted			
Level:	Delegated Business Meeting			
Ref. No. : Location :	21/02036/FUL 12 Galpins Road Thornton Heath	Ward: Type:	West Thornton Full planning permission	
Proposal :	CR7 6EA Alterations including erection of two storey rear extension, outbuilding and the conversion from self-contained property into three separate dwellings.			
Date Decision:	23.08.21			
Permission Refused				
Level:	Delegated Business Meeting			
Ref. No. : Location :	21/02307/FUL Best Western Plus 2 Dunheved Road South Thornton Heath CR7 6AD	Ward : Type:	West Thornton Full planning permission	
Proposal :	Replace cladding on two parts of the building on the Ground floor with render to match existing render on upper part of the building.			
Date Decision:	23.08.21			
Permission Gr	anted			

Level:	Delegated Business Meeting		
Ref. No. :	21/02651/ADV	Ward :	West Thornton

Decisions (Ward Order) since last Planning Control Meeting as at: 31st August 2021				
Location :	Various Sites In Brigstock Road Thornton Heath CR7 7JE	Туре:	Consent to display advertisements	
Proposal :	Display of 6 lamppost banner sites along B266 Station.	8 Brigstock	Road near Thornton Heath	
Date Decision:	25.08.21			
Consent Grant	ted (Advertisement)			
Level:	Delegated Business Meeting			
Ref. No. : Location : Proposal :	21/02859/HSE 65 Mayfield Road Thornton Heath CR7 6DN Demolition and erection of part two storey part construction of hip to gable loft conversion with lights in the front, and erection of outbuilding.	•	•	
Date Decision:	17.08.21			
Permission Re	fused			
Level:	Delegated Business Meeting			
Ref. No. : Location : Proposal :	21/03321/FUL 44 Broughton Road Thornton Heath CR7 6AL Alterations, conversion of single-dwelling to for shaped rear dormer extension, erection of sing 3 rooflights in front roofslope.			
Date Decision:	27.08.21			
Permission Refused				
Level:	Delegated Business Meeting			
Ref. No. : Location :	21/03575/GPDO 2 Colliers Water Lane Thornton Heath CR7 7LA	Ward : Type:	West Thornton Prior Appvl - Class A Larger House Extns	
Proposal :	Erection of a single storey rear extension projecting out 6 metres from the rear wall of the original house with a height to the eaves of 3 metres and a maximum overall height of 3 metres			

Date Decision: 25.08.21

Prior Approval No Jurisdiction (GPDO)

Level:	Delegated Business Meeting		
Ref. No. : Location :	21/04105/NMA Irvine Court 3 Dunheved Road North Thornton Heath CR7 6AX	Ward : Type:	West Thornton Non-material amendment
Proposal :	Non-Material Amendment to Planning Permission Ref 17/03574/FUL for Construction of lower ground floor and third floors and first and second floor side extensions to provide an additional 4 one bedroom, 3 two bedroom and 2 three bedroom flats, recladding of building, relocation of bin store plus the creation of 15no. car parking spaces, 35no. cycle parking spaces and hard and soft landscaping measures.		
Date Decision:	27.08.21		
Approved			
Level:	Delegated Business Meeting		

52